# CITY OF MOUNDS VIEW CITY COUNCIL MEETING AGENDA MOUNDS VIEW CITY HALL Monday, October 9, 2023 6:00 p.m.

1. CALL TO ORDER

## 2. PLEDGE OF ALLEGIANCE

3. ROLL CALL: Meehlhause, Cermak, Gunn, Lindstrom

## 4. APPROVAL OF AGENDA

## 5. CONSENT AGENDA

- A. Approval of Minutes: September 25, 2023
- B. Just and Correct Claims
- C. Res 9813 Approving Promotion of Investigator Hellpap to Deputy Chief
- D. Res 9807 Authorizing a Recruitment Process for Ice Rink Attendants

## 6. SPECIAL ORDER OF BUSINESS

## 7. PUBLIC COMMENT

Citizens may speak to issues not on tonight's agenda. Before speaking, please give your full name and address for the minutes. Also, please limit your comments to three minutes.

## 8. COUNCIL BUSINESS

- A. PUBLIC HEARING: Second Reading and Adoption Ordinance 1009; Amending the Mounds View City Charter to Correct Typographical, Punctuation, and Spelling Errors in Multiple Chapters ROLL CALL VOTE CANCELED (MOVED TO 10/23/2023)
- B. **PUBLIC HEARING:** Resolution 9808, Approving a Chicken-Keeping License for Saif Alnabi, 7624 Spring Lake Road
- C. **PUBLIC HEARING**: Resolution 9809, Adopting a Special Assessment Levy for Delinquent Public Utility Accounts
- D. **PUBLIC HEARING**: Resolution 9810, Approving an Amendment to the O'Neil Property Planned Unit Development for a 20 Car Parking Lot at 2442 Mounds View Blvd.
- E. **PUBLIC HEARING**: Resolution 9812, Adopting a Special Assessment Levy for Unpaid Diseased Tree Charges
- F. **PUBLIC HEARING:** Resolution xxxx, Approving a Dog Kennel License Application for Dori Etnier, 5277 Edgewood Drive – **CANCELED**

## 9. **REPORTS**

- A. Reports of Mayor and Council
- B. Reports of Staff
- C. Reports of City Attorney
- 10. NEXT COUNCIL WORK SESSION: Monday, November 6, 2023 at 6 pm NEXT COUNCIL MEETING: Monday, October 23, 2023 at 6 pm
- 11. ADJOURNMENT

		CIT	OF THE MOUNDS TY OF MOUNDS VII TY COUNTY, MINN	
		2	2401 Mounds View Bo	Regular Meeting September 25, 2023 Mounds View City Hall oulevard, Mounds View, MN 55112 6:02 P.M.
1.	MEH	ETING IS CALLED TO	ORDER	
2.	PLE	DGE OF ALLEGIANC	E	
3.	ROL	L CALL: Cermak, Gun	n, Lindstrom, and Mee	ehlhause
	NOT	PRESENT: None.		
4.	APP A.	ROVAL OF AGENDA Monday, September 2	25, 2023, City Counci	l Agenda.
	g Maye erly Re	1	the agenda be revised	l to include Item 6A – Public Works
MOT amen		ECOND: Gunn/Cermak.	To Approve the Mor	nday, September 25, 2023, agenda as
		Ayes – 4	Nays – 0	Motion carried.
5.	CON A. B.	SENT AGENDA Approval of Minutes Just and Correct Clai		
MOT	ION/S	ECOND: Lindstrom/Gun	n. To Approve the Co	onsent Agenda as presented.
		Ayes-4	Nays – 0	Motion carried.
6.	SPE	CIAL ORDER OF BUS	INESS	
	А.	Public Works Quarte	erly Report	
Publi				ovided the Council with a quarterly

44 report from the Public Works Department. He commented on the amount of water the City 45 pumped and treated in the past quarter, noting there were five watermain breaks. He explained

80,680 feet of sanitary sewer lines had been cleaned this year and 32,000 feet of line had been 1 2 televised. He stated 608 miles of street have been swept. He reviewed the park maintenance that had been completed this year. He commented on the number of trees that have been removed 3 (130) and marked for removal (100+) by the City Arborist. He stated EAB and oak wilt were 4 hitting the community hard. He provided further comment on the parks programming and park 5 rentals. 6 7 8 Public Works/Parks and Recreation Director Peterson reported both Spring Lake Road and Pleasant View flooded due to blockage in the storm drainage. He explained the contractor was 9 responsible for making sure these remained open. 10 11 Public Works/Parks and Recreation Director Peterson then provided the Council with an update 12 on the City's water treatment facility. He explained Phase I of the project was in litigation and 13 Phase II was nearing completion. 14 15 Public Works/Parks and Recreation Director Peterson discussed the stormwater pond assessment 16 that was completed by Stantec and reported the City held a neighborhood meeting for the Silver 17 View Pond. He stated a neighborhood meeting would be held for Ardan Pond on Thursday, 18 September 28. 19 20 Council Member Gunn asked that staff create a list of recommended or preferred tree plantings 21 22 for residents that have lost trees to EAB or oak wilt. Public Works/Parks and Recreation Director Peterson recommended these residents speak with the City Arborist. He discussed how the City 23 24 was working to replace its forest with a variety of tree species. 25 Council Member Lindstrom thanked Public Works/Parks and Recreation Director Peterson and 26 his team for all of their efforts on behalf of the community. Further discussion ensued regarding 27 the usage of the volleyball courts. 28 29 Public Works/Parks and Recreation Director Peterson reported the community was in a severe 30 drought and even with the recent rain, the City would have to become even stricter with the water 31 restrictions, which meant no irrigation would be allowed. He urged all residents to reduce their 32 33 water usage. 34 Bob King, 7408 Silver Lake Road, explained he has one ash tree and one oak tree that have to be 35 removed from his property. He urged residents to speak with several contractors in order to 36 ensure they are providing fair rates. 37 38 39 Sharon Kirscher, 8406 Red Oak Drive, asked what kind of damage the chestnut borer was doing. Public Works/Parks and Recreation Director Peterson explained this was another insect that was 40 41 impacting oak trees. He stated there was no treatment for this insect. City Administrator Zikmund reported the chestnut borer was mostly impacting burl and white oaks. He understood 42 there was a new herbicide that could be used to treat for this insect. He stated strong trees could 43 survive this insect. 44 45

Acting Mayor Meehlhause thanked Public Works/Parks and Recreation Director Peterson for all
 of his efforts on behalf of the community.

# 7. PUB

PUBLIC COMMENT

6 Rene Johnson, 7385 Pleasant View Drive, stated she was struggling to get a date to drop the 7 trailer for the junior library. She anticipated the first dates in October would have to be pushed 8 back. She asked that the trailer be allowed to be parked at the burn lot at Ardan Park instead of at 9 Laddie Lake. She stated this change would provide ample parking for her volunteers. Staff 10 supported the requested change.

11

3 4

5

Valerie Amundsen, 3048 Woodale Drive, requested the City send a welcome letter to homes that sell in the community. She believed this would be a great way for the City to communicate with new Mounds View residents.

15

Sharon Kirscher, 8406 Red Oak Drive, thanked Public Works/Parks and Recreation Director
Peterson and the City Arborist for all they do on behalf of the City.

# 19 8. COUNCIL BUSINESS

20 21 22

23

18

# A. Introduction and First Reading of Ordinance 1009; Amending the Mounds View City Charter to Correct Typographical, Punctuation, and Spelling Errors in Multiple Chapters.

City Administrator Zikmund requested the Council introduce an Ordinance that would amend the Mounds View City Charter to correct typographical, punctuation and spelling errors in multiple chapters. He reported this item came from the Charter Commission. Staff commented further on the proposed typographical changes and recommended the Council introduce the Ordinance.

28
29 Council Member Gunn asked if the City had a City Clerk. City Administrator Zikmund explained
30 Rayla Ewald was the City's official City Clerk.

31

Brian Amundsen, 3048 Woodale Drive, commented on the amendments that were being proposed noting a minor portion of language in Chapter 12 was missed and was being added. He thanked Barb Benesch for creating a table that showed the changes that had been made to the City Charter since 1979.

36

MOTION/SECOND: Lindstrom/Gunn. To Waive the First Reading and Introduce Ordinance
 1009; Amending the Mounds View City Charter to Correct Typographical, Punctuation, and
 Spelling Errors in Multiple Chapters.

- 41 ROLL CALL: Cermak/Gunn/Lindstrom/Meehlhause.
- 42
- 43 44

40

Ayes -4 Nays -0 Motion carried.

45 B. Second Reading and Adoption of Ordinance 1005; Amending Section 31.001

1 2 3

# (B) of the Mounds View City Code Regarding the Composition of the Council and Establishing a Vice Acting Mayor.

City Administrator Zikmund requested the Council adopt an Ordinance amending Section 31.001
(B) of the Mounds View City Code regarding the Composition of the Council and Establishing a
Vice Acting Mayor. He explained the Charter Commission was also coming forward with a
Charter amendment, which would be six months behind this action.

8

9 Council Member Lindstrom asked if the Council could substitute the Charter Commission 10 language at Second Reading. City Attorney Riggs reported the Council could take this action. 11 However, he made it known the Ordinance was sufficient as it was written. He explained this 12 was a preemptive correction in the event Acting Mayor Meehlhause was not available and the 13 City Council had to take action on a matter. He indicated this was a band aid and the fix was 14 through the Charter.

15

Brian Amundsen, 3048 Woodale Drive, reported the Charter Commission put language together
 quickly to address this matter and the Resolution was delivered to staff on Thursday. He reported

this was the correct solution. He asked that the Council table this Ordinance in order to allow the

19 Charter Commission's matter to come before the Council in October.

20

City Attorney Riggs stated the significant difference in the ordinance was it included language for an Acting Mayor and a Vice Acting Mayor, which was two different positions. He supported the City Council appointing a Vice Acting Mayor at any time, and should not have to be set at the

24 first meeting in January.

25

26 Council Member Lindstrom thanked Mr. Amundsen for voicing his concerns. He understood this 27 matter was more of a Charter function than an Ordinance matter. However, after hearing from the

City Attorney, he did not believe it would be in the City's best interest to wait six months to have

- 29 this language in place.
- 30

Mr. Amundsen stated the City had certain emergency processes in place that give the City Administrator powers if the mayor is not available. City Attorney Riggs reported this was fairly difficult to invoke. He stated if something were to happen to Acting Mayor Meehlhause and he wasn't able to attend meetings for the next two months, the City would be in trouble. He was of the opinion the Council should move forward with this Ordinance to ensure the City has proper channels in place should an emergency situation occur. He reiterated that the language could be amended in the future should the need arise.

38

MOTION/SECOND: Gunn/Cermak. To Waive the Second Reading and Adopt Ordinance
 1005; Amending Section 31.001 (B) of the Mounds View City Code Regarding the Composition
 of the Council and Establishing a Vice Acting Mayor.

42

43 Council Member Lindstrom stated he understood the need for this Ordinance, noting he would be 44 offering his support. However, he would like to see the City bring the two languages in 45 alignment.

1								
2	Acting Mayor	Meehlhause and	Council M	Aember Gui	nn supported	this recommer	ndation.	
3 4	POLL CALL	: Cermak/Gunn/L	indstrom/N	Maahlhausa				
4 5	KOLL CALL		musuom/1	viccinnausc	·•			
6		Ayes – 4		Nays –	0	Motion carri	ed.	
7	C			<b>D</b> (1)	<b>D</b> 11		<b>a 1</b> 1	
8	С.	Charter Com		Petition	Regarding	Organized	Solid	Waste,
9		Determination	of Sufficie	ency.				
10 11	City Attorney	Riggs reviewed	an inform	national iter	n with the (	ouncil regardi	na a neti	tion that
12	• •	mitted to the City				U	<b>U</b> 1	
12		petition was being			0	00		
14	-	of response to Bo		-		inte. Tre unders		ie would
15	be some type	of response to Do	o Ring sol		Week.			
16	Council Men	nber Lindstrom a	sked if th	ere was a	special elect	tion in Februar	v. could	a ballot
17		added regarding			1			
18	possibly occu	0 0	0		5	J 88 ]	L	
19	1 5							
20	Bob King, 74	108 Silver Lake H	Road, com	mented on	how slow t	he mail service	e was in	Mounds
21	View. He en	couraged the City	y to contin	nue to ema	il him in o	der to improv	e commi	unication
22	between hims	self and the City.						
23								
	D.	Resolution 98	811, App	oroving V	arious Sic	lewalk Panel	Repai	rs and
23				0		lewalk Panel	Repai	rs and
23 24	D.	Resolution 98 Replacement at	t the Com	munity Ce	nter.		-	
23 24 25	D. Public Works	<b>Resolution 98</b> <b>Replacement at</b> s/Parks and Recro	t the Com	munity Cer rector Peter	nter. rson requeste	ed the Council	approve	e various
23 24 25 26	D. Public Works sidewalk pane	<b>Resolution 98</b> <b>Replacement at</b> s/Parks and Recre el repairs and rep	t the Com eation Dir lacement	munity Cer rector Peter at the Com	nter. rson requeste munity Cent	ed the Council er. He reported	approve l several	various concrete
23 24 25 26 27 28 29	D. Public Works sidewalk pane panels have	Resolution 98 Replacement at s/Parks and Recro el repairs and rep been marked for	t <b>the Com</b> eation Dir lacement a removal	munity Cer rector Peter at the Com for the sat	nter. rson requeste munity Cent fety of the	ed the Council er. He reported public. He exp	approve l several plained s	e various concrete staff had
23 24 25 26 27 28 29 30	D. Public Works sidewalk pane panels have contacted two	<b>Resolution 98</b> <b>Replacement at</b> s/Parks and Recre el repairs and rep	t <b>the Com</b> eation Dir lacement a removal	munity Cer rector Peter at the Com for the sat	nter. rson requeste munity Cent fety of the	ed the Council er. He reported public. He exp	approve l several plained s	e various concrete staff had
23 24 25 26 27 28 29 30 31	D. Public Works sidewalk pane panels have	Resolution 98 Replacement at s/Parks and Recro el repairs and rep been marked for	t <b>the Com</b> eation Dir lacement a removal	munity Cer rector Peter at the Com for the sat	nter. rson requeste munity Cent fety of the	ed the Council er. He reported public. He exp	approve l several plained s	e various concrete staff had
23 24 25 26 27 28 29 30 31 32	D. Public Works sidewalk pane panels have contacted two \$14,100.	<b>Resolution 98</b> <b>Replacement at</b> s/Parks and Recre el repairs and rep been marked for o companies for o	t <b>the Com</b> eation Dir lacement a removal estimates	munity Cer rector Peter at the Com for the sat and the lov	nter. son requeste munity Cent fety of the v bid was re	ed the Council er. He reported public. He exp eceived from D	approve l several plained s DNS Con	e various concrete staff had crete for
23 24 25 26 27 28 29 30 31 32 33	D. Public Works sidewalk pane panels have contacted two \$14,100. MOTION/SE	Resolution 98 Replacement at s/Parks and Recru el repairs and rep been marked for o companies for o COND: Lindstro	t <b>the Com</b> eation Dir lacement a removal estimates a	munity Cer rector Peter at the Com for the sat and the lov k. To Wai	nter. rson requeste munity Cent fety of the v bid was re ve the Read	ed the Council er. He reported public. He exp eccived from D	approve l several plained s DNS Con Resolutio	e various concrete staff had crete for
<ol> <li>23</li> <li>24</li> <li>25</li> <li>26</li> <li>27</li> <li>28</li> <li>29</li> <li>30</li> <li>31</li> <li>32</li> <li>33</li> <li>34</li> </ol>	D. Public Works sidewalk pane panels have contacted two \$14,100. MOTION/SE	<b>Resolution 98</b> <b>Replacement at</b> s/Parks and Recre el repairs and rep been marked for o companies for o	t <b>the Com</b> eation Dir lacement a removal estimates a	munity Cer rector Peter at the Com for the sat and the lov k. To Wai	nter. rson requeste munity Cent fety of the v bid was re ve the Read	ed the Council er. He reported public. He exp eccived from D	approve l several plained s DNS Con Resolutio	e various concrete staff had crete for
<ol> <li>23</li> <li>24</li> <li>25</li> <li>26</li> <li>27</li> <li>28</li> <li>29</li> <li>30</li> <li>31</li> <li>32</li> <li>33</li> <li>34</li> <li>35</li> </ol>	D. Public Works sidewalk pane panels have contacted two \$14,100. MOTION/SE	Resolution 98 Replacement at s/Parks and Recre el repairs and rep been marked for o companies for o COND: Lindstro arious Sidewalk P	t <b>the Com</b> eation Dir lacement a removal estimates a om/Cermal anel Repa	munity Cer rector Peter at the Com- for the sat and the low k. To Waiv irs and Rep	nter. son requester munity Cent fety of the v bid was re ve the Read lacement at	ed the Council er. He reported public. He exp ecceived from D ing and Adopt the Community	approve l several plained s DNS Con Resolution Center.	e various concrete staff had crete for
<ol> <li>23</li> <li>24</li> <li>25</li> <li>26</li> <li>27</li> <li>28</li> <li>29</li> <li>30</li> <li>31</li> <li>32</li> <li>33</li> <li>34</li> <li>35</li> <li>36</li> </ol>	D. Public Works sidewalk pane panels have contacted two \$14,100. MOTION/SE	Resolution 98 Replacement at s/Parks and Recru el repairs and rep been marked for o companies for o COND: Lindstro	t <b>the Com</b> eation Dir lacement a removal estimates a om/Cermal anel Repa	munity Cer rector Peter at the Com for the sat and the lov k. To Wai	nter. son requester munity Cent fety of the v bid was re ve the Read lacement at	ed the Council er. He reported public. He exp eccived from D	approve l several plained s DNS Con Resolution Center.	e various concrete staff had crete for
23 24 25 26 27 28 29 30 31 32 33 34 35 36 37	D. Public Works sidewalk pane panels have contacted two \$14,100. MOTION/SE Approving Va	<b>Resolution 98</b> <b>Replacement at</b> s/Parks and Recre el repairs and rep been marked for o companies for o COND: Lindstro arious Sidewalk P Ayes – 4	t <b>the Com</b> eation Dir lacement a removal estimates a om/Cermal anel Repa	munity Cer rector Peter at the Com- for the sat and the low k. To Waiv irs and Rep	nter. son requester munity Cent fety of the v bid was re ve the Read lacement at	ed the Council er. He reported public. He exp ecceived from D ing and Adopt the Community	approve l several plained s DNS Con Resolution Center.	e various concrete staff had crete for
23 24 25 26 27 28 29 30 31 32 33 34 35 36 37 38	D. Public Works sidewalk pane panels have contacted two \$14,100. MOTION/SE Approving Va	<b>Resolution 98</b> <b>Replacement at</b> s/Parks and Recru- el repairs and rep been marked for o companies for o COND: Lindstro arious Sidewalk P Ayes – 4	t <b>the Com</b> eation Dir lacement a removal estimates a om/Cermal anel Repa	munity Cer rector Peter at the Com for the Sat and the lov k. To Waiv irs and Rep Nays –	nter. son requester munity Cent fety of the v bid was re ve the Read lacement at	ed the Council er. He reported public. He exp ecceived from D ing and Adopt the Community	approve l several plained s DNS Con Resolution Center.	e various concrete staff had crete for
23 24 25 26 27 28 29 30 31 32 33 34 35 36 37	D. Public Works sidewalk pane panels have contacted two \$14,100. MOTION/SE Approving Va	<b>Resolution 98</b> <b>Replacement at</b> s/Parks and Recre el repairs and rep been marked for o companies for o COND: Lindstro arious Sidewalk P Ayes – 4	t <b>the Com</b> eation Dir lacement a removal estimates a om/Cermal anel Repa	munity Cer rector Peter at the Com for the Sat and the lov k. To Waiv irs and Rep Nays –	nter. son requester munity Cent fety of the v bid was re ve the Read lacement at	ed the Council er. He reported public. He exp ecceived from D ing and Adopt the Community	approve l several plained s DNS Con Resolution Center.	e various concrete staff had crete for
<ol> <li>23</li> <li>24</li> <li>25</li> <li>26</li> <li>27</li> <li>28</li> <li>29</li> <li>30</li> <li>31</li> <li>32</li> <li>33</li> <li>34</li> <li>35</li> <li>36</li> <li>37</li> <li>38</li> <li>39</li> </ol>	D. Public Works sidewalk pane panels have contacted two \$14,100. MOTION/SE Approving Va 9. REPO A.	Resolution 98 Replacement at s/Parks and Recre el repairs and rep been marked for o companies for o COND: Lindstro arious Sidewalk P Ayes – 4 ORTS Reports of May	t the Com eation Dir lacement a removal estimates a om/Cermal anel Repa	munity Cer rector Peter at the Com for the sat and the lov k. To Waiv irs and Rep Nays – ouncil.	nter. rson requested munity Cent fety of the v bid was re- ve the Read lacement at 0	ed the Council er. He reported public. He exp ecceived from D ing and Adopt the Community Motion carri	approve l several plained s DNS Con Resolution Center. ed.	e various concrete staff had crete for on 9811,
<ol> <li>23</li> <li>24</li> <li>25</li> <li>26</li> <li>27</li> <li>28</li> <li>29</li> <li>30</li> <li>31</li> <li>32</li> <li>33</li> <li>34</li> <li>35</li> <li>36</li> <li>37</li> <li>38</li> <li>39</li> <li>40</li> </ol>	D. Public Works sidewalk pane panels have contacted two \$14,100. MOTION/SE Approving Va 9. REPO A. Council Mem	<b>Resolution 98</b> <b>Replacement at</b> s/Parks and Recru- el repairs and rep been marked for o companies for o COND: Lindstro arious Sidewalk P Ayes – 4	t the Com eation Dir lacement a removal estimates a om/Cermal anel Repa	munity Cer rector Peter at the Com for the sat and the lov k. To Wait irs and Rep Nays – ouncil.	nter. rson requested munity Cent fety of the v bid was re ve the Read lacement at 0	ed the Council er. He reported public. He exp ecceived from D ing and Adopt the Community Motion carri the Park Comr	approve l several plained s DNS Con Resolution Center. ed.	e various concrete staff had crete for on 9811,
<ol> <li>23</li> <li>24</li> <li>25</li> <li>26</li> <li>27</li> <li>28</li> <li>29</li> <li>30</li> <li>31</li> <li>32</li> <li>33</li> <li>34</li> <li>35</li> <li>36</li> <li>37</li> <li>38</li> <li>39</li> <li>40</li> <li>41</li> </ol>	D. Public Works sidewalk panels panels have contacted two \$14,100. MOTION/SE Approving Va 9. REPO A. Council Mem Tuesday, Sep	Resolution 98 Replacement at s/Parks and Recre el repairs and rep been marked for o companies for o COND: Lindstro arious Sidewalk P Ayes – 4 ORTS Reports of May	t the Com eation Dir lacement a removal estimates a om/Cermal anel Repa	munity Cer rector Peter at the Com for the sat and the low k. To Waiv irs and Rep Nays – ouncil. attended the	nter. rson requested munity Cent fety of the v bid was re- ve the Read lacement at 0 0 e Festival in nt festival w	ed the Council er. He reported public. He exp eccived from D ing and Adopt the Community Motion carri the Park Comr vas provided.	approve l several plained s DNS Con Resolutio Center. ed. ed. nittee me	e various concrete staff had crete for on 9811, on 9811,

Council Member Gunn reported she attended a Cable Commission meeting last week. She 1 2 commented on the meeting and streaming rate increase that would be put in place. 3 Acting Mayor Meehlhause thanked Public Works/Parks and Recreation Director Peterson for 4 hosting the Silver View Pond neighborhood meeting last week. He discussed how improving this 5 pond quality would benefit the community. 6 7 8 Acting Mayor Meehlhause thanked Vern Rice for moderating the Mayoral Candidate Forum last Thursday. 9 10 Acting Mayor Meehlhause stated he attended a Twin Cities Gateway board meeting last week 11 and he was pleased to report revenues were up 6% for the first six months of 2023. 12 13 B. **Reports of Staff.** 14 • Dog Kennel Licensing – 3 or more issue 15 16 City Administrator Zikmund asked if the Council supported allowing residents to have three dogs 17 as pets, with no breeding. The consensus of Council was to support this recommendation. 18 19 • Noise Ordinance Conflict – 6:00 a.m. vs 7:00 a.m. 20 21 City Administrator Zikmund asked if the Council wanted to allow the noise ordinance to kick in 22 at 6:00 a.m. or 7:00 a.m. He stated based on feedback from residents, he did not believe the 23 public wanted noise before 7:00 a.m. 24 25 Public Works/Parks and Recreation Director Peterson requested the City still allow commercial 26 districts to begin making noise at 6:00 a.m. He reported all contractors could not begin work until 27 7:00 a.m. 28 29 30 City Administrator Zikmund explained half of the noise complaints were coming from trash haulers that were visiting apartment complexes before 6:00 a.m. 31 32 Council Member Lindstrom asked if the Council could give the City an exclusion from the 33 34 Ordinance. City Attorney Riggs reported this could be done. He indicated if apartment complex pickup times were adjusted the haulers would be impacted or disrupted. 35 36 Rebecca Scholl, 2467 Hillview Road, stated as a construction worker, it benefits workers to start 37 work early in the day to avoid the heat. She reported she believed it was safer to have trash 38 39 haulers coming early in the day before children are on the street and walking to schools. 40 Further discussion ensued regarding the schedules followed for trash haulers when picking up 41 trash at apartment complexes. 42 43 44 The Council supported keeping the Noise Ordinance language as is. 45

1	City .	Administrator Zikmund reviewed the a	genda items the Council would be addressing at their
2	Octol	per 2 worksession meeting.	
3			
4		C. Reports of City Attorney.	
5			
6	City 2	Attorney Riggs had nothing additional	to report.
7			
8	10.	Next Council Work Session:	Monday, October 2, 2023, at 6:00 p.m.
9		Next Council Meeting:	Monday, October 9, 2023, at 6:00 p.m.
10			
11	11.	ADJOURNMENT	
12	<b>T</b> C1		
13	The r	neeting was adjourned at 7:17 p.m.	
14	T		
15	Trans	scribed by:	
16	TT · 1		
17		Guenther	
18	Minu	te Maker Secretarial	

THIS PAGE LEFT BLANK INTENTIONALLY

# CITY OF MOUNDS VIEW COUNTY OF RAMSEY STATE OF MINNESOTA

# APPROVING JUST AND CORRECT CLAIMS AGAINST CITY FUNDS

WHEREAS, the City of Mounds View, pursuant to Minnesota Statute 412.141, has full authority over the financial affairs of the City and;

WHEREAS, the City Council has reviewed the claim number

20379	through	20379	in the amount of	\$ 952.93
582	through	588	in the amount of	\$ 134,257.60
153621	through	153698	in the amount of	\$ 171,565.51

# TOTAL AMOUNT OF CLAIMS PRESENTED

<u>\$ 306,776.04</u>

And has found said claims to be just and correct;

It was moved that the City Council of Mounds View hereby approve the Attached list of claims dated 10/10/23 by vote \_\_\_\_\_\_ ayes \_\_\_\_\_ nays.

**Finance Director** 

10/03/: PACKET VENDOR BANK:	: 03517 SET: 01	Child Sup	port ounds View	DIRECT PAYAE			2		15t PAG	Æ: 1
VENDOR	I.D.		NAME		CHECK TYPE	CHECK DATE	DISCOUNT	AMOUNT	CHECK NO#	CHECK AMOUNT
M7152	I-99520231	005	MN Child Suppor Case #001524427	-		)/05/2023		952.93	020379	952.93
		REGULAR C	EN CHECKS: CHECKS: KS:	* NO# 1 0 0 0 0 0	נם	SCOUNTS 0.00 0.00 0.00 0.00 0.00 0.00	CHECK AMT 952.93 0.00 0.00 0.00 0.00 0.00	TOTA	AL APPLIED 952,93 0.00 0.00 0.00 0.00 0.00	

0.00

0.00

0.00

952.93

0,00

952.93

0

1

CORRECTIONS:

BANK TOTALS:

9/27/2023	7:50 AM		DIRECT PAYABLES CHECK REGISTER
PACKET:	03505	Ck Date 09-21-2023 - 6	
VENDOR SET:	01	City of Mounds View	*** DRAFT/OTHER LISTING ***
BANK:	PYBNK	Western Bank	

2 nd PAGE: 1

VENDOR	I.D.	NAME		ITEM TYPE	PAID DATE	DISCOUNT	AMOUNT	ITEM NO#	ITEM AMOUNT
H3005		90 Degree Benefits							
115005	I-12020230907	Med Exp Sourcewell		D 10/	01/2023		16,403.85	000582	
	1-12020230921	Med Exp Sourcewell			01/2023		21,081.04	000582	37,484.89
	1 12020230921	Hed hap bouldewell		D 10)	01/2025		21,001.01	000002	57,464.05
		C							
	* * BAN	K TOTALS * *	NO#	DIS	COUNTS	CHECK AMT	TOT	AL APPLIED	
	REGULAI	R CHECKS:	0		0,00	0,00		0,00	
	HANDWR	ITTEN CHECKS:	0		0.00	0.00		0.00	
	PRE-WR	ITE CHECKS:	0		0,00	0.00		0.00	
	DRAFTS	:	1		0.00	37,484.89		37,484.89	
	VOID C	HECKS:	0		0.00	0.00		0.00	
	NON CHI	ECKS:	0		0.00	0.00		0.00	
	CORREC	TIONS:	0		0.00	0.00		0.00	
	BANK T	OTALS:	1		0.00	37,484.89		37,484.89	

10/03/2023	2:39 PM		DIRECT PAYABLES CHECK REGISTER
PACKET :	03516	Ck Date 10-05-2023 - 9	
VENDOR SET:	01	City of Mounds View	*** DRAFT/OTHER LISTING ***
BANK:	PYBNK	Western Bank	

3<sup>rd</sup> PAGE: 1

VENDOR	I.D <sub>30</sub>	NAME	ITEM TYPE	PAID DATE	DISCOUNT	AMOUNT	ITEM NO#	ITEM AMOUNT
E1200		EFTPS-Direct						
	I-T1 20231005	Income Tax W/H	D 10	/05/2023		16,539.21	000583	
	I-T3 20231005	FICA W/H	D 10	/05/2023		13,272.96	000583	
	I-T4 20231005	Medicare W/H	D 10	/05/2023		5,198.00		35,010.17
H1016		HSA Bank						
	I-12520231005	C1211 HSA CONTRIBUTIONS	D 10	/05/2023		7,837.54	000584	7,837.54
10025		ICMA Retirement Trust - 4	57					
	I-40020231005	Payroll W/H	D 10	/05/2023		1,621.15	000585	
	I-40220231005	Roth Payroll W/H	D 10	/05/2023		405.00	000585	
	I-40320231005	Payroll W/H	D 10	/05/2023		1,184.37	000585	
	I-41520231005	Payroll W/H	D 10	/05/2023		3,317.99	000585	6,528.51
M0658		MN State Retirement Syste	π					
	I-40120231005	#98995-01 MN	D 10	/05/2023		2,727.70	000586	
	I-40420231005	#98995-01 MN ROTH	D 10	/05/2023		150,00	000586	
	I-40520231005	#98995-01 MN	D 10	/05/2023		130.24	000586	3,007,94
M7342		MN Dept of Revenue						
	I-T2 20231005	State Income Tax	D 10	/05/2023		7,514.96	000587	7,514.96
P9250		Public Employees Retireme	nt Ass					
	I-00120231005	PERA 643400	D 10	/05/2023		13,939.80	000588	
	I-00220231005	PERP 643400	D 10	/05/2023		22,933.79		36,873.59
	* * BAN	IK TOTALS ** NO	# DI	SCOUNTS	CHECK AMT	ጥርጥ	AL APPLIED	
	REGULA	AR CHECKS: 0		0.00	0,00	201	0.00	
	HANDWF	AITTEN CHECKS: 0		0.00	0,00		0.00	
	PRE-WF	TTE CHECKS: 0		0.00	0.00		0,00	

	0	0.00	0,00	0.00
HANDWRITTEN CHECKS:	0	0.00	0.00	0,00
PRE-WRITE CHECKS:	0	0.00	0.00	0.00
DRAFTS:	6	0.00	96,772.71	96,772.71
VOID CHECKS:	0	0.00	0.00	0,00
NON CHECKS:	0	0.00	0.00	0.00
CORRECTIONS:	0	0.00	0.00	0.00
BANK TOTALS:	6	0.00	96,772.71	96,772.71

VENDOR SET: 01 City of Mounds View

BANK: \* ALL BANKS

DATE RANGE: 0/00/0000 THRU 99/99/9999



1th	PAGE :	
1		

		(	CHECK			CHECK	CHECK	CHECK
VENDOR I.D.	NAME	STATUS	DATE	AMOUNT	DISCOUNT	NO	STATUS	AMOUNT
C-CHECK	VOID CHECK	V 10/10,	/2023			153640		
C-CHECK	VOID CHECK	V 10/10,	/2023			153641		
C-CHECK	VOID CHECK	V 10/10,	/2023			153642		
C-CHECK	VOID CHECK	V 10/10,	/2023			153664		
C-CHECK	VOID CHECK	V 10/10,	/2023			153694		
C-CHECK	VOID CHECK	V 10/10,	/2023			153695		
C-CHECK	VOID CHECK	V 10/10,	/2023			153696		

* * TOTALS	* * NO		INVOICE AMOUNT	DISCOUNTS	CHECK AMOUNT
REGULAR CHECKS:	0		0.00	0.00	0.00
HAND CHECKS:	0		0.00	0.00	0.00
DRAFTS:	0		0.00	0.00	0.00
EFT:	0		0.00	0.00	0.00
NON CHECKS:	0		0.00	0.00	0.00
VOID CHECKS:	7	VOID DEBITS	0.00		
		VOID CREDITS	0.00	0.00	

#### TOTAL ERRORS: 0

	NO	INVOICE AMOUNT	DISCOUNTS	CHECK AMOUNT
VENDOR SET: 01 BANK: *	TOTALS: 7	0.00	0.00	0.00
BANK: * TOTALS:	7	0.00	0.00	0.00

VENDOR SET: 01 City of Mounds View

A/P HISTORY CHECK REPORT

PAGE: 2

BANK: APBNK US Bank

VENDOR I.D.	NAME	CHECK STATUS DATE	AMOUNT	CHECK DISCOUNT NO	
1 I-000202310049303 700 1152	ESTATE OF SUSAN FISH US REFUND UTILITY DELQ. RECIEVABLE	R 10/10/2023 08-0360-00	12.82	15362	1 12.82
1 I-000202310049304 700 1152	THOMAS & CAROLE LABR US REFUND UTILITY DELQ. RECIEVABLE	R 10/10/2023 10-1920-00	69.01	15362	2 69.01
1 I-000202310049305 700 1152	TRADEMARK TITLE US REFUND UTILITY DELQ. RECIEVABLE	R 10/10/2023 07-1540-01	299.05	15362	3 299.05
1 I-202310049299 100 3235	Dori Etnier Ref-Kennel Chg KENNEL LICENSE	R 10/10/2023 Dori Etnier: Refund-	45.00	15362	45.00
A2220 I-I6404 460 4200-3030 I-I6405	Action Fleet, Inc. Decommission PD #172 OTHER PROFESSIONAL SERVICES Replace Cntr Console PD #172	R 10/10/2023 Decommission PD #172 R 10/10/2023	615.00	15362	
100 4200-5130 A5015 I-1-91786	REPAIRS, EQUIPMENT All Seasons Rental Concrete for Greenfield Park		385.42	15362	
100 4360-1230 A5045 I-CI00041096 100 4200-1600	SUPPLIES, EQUIPMENT Allina Health System 4 AED Pads Heartsafe Package OPERATING SUPPLIES	Concrete for Greenfi R 10/10/2023 4 AED Pads Heartsafe	304.81	15362	304.81 27 180.00
A5080 C-1LW9-6FMF-4GCD 252 4350-1230	Amazon Capital Services Shipping Charge Refunded SUPPLIES, EQUIPMENT	R 10/10/2023 Shipping Charge Refu	9.23CR	15362	
I-1KLX-7MHF-XCWJ 252 4732-1230 252 4730-1230 I-1LR6-1K93-MGGK	Beverage Dispensers etc SUPPLIES, EQUIPMENT SUPPLIES, EQUIPMENT HDMI Cables, USB etc	R 10/10/2023 Card Games, Bingo et Beverage Dispensers R 10/10/2023	94.98 228.14	1536: 1536:	
252 4350-1230 I-1NXY-46TW-3RDF 100 4160-1600 I-1T7Y-JW1T-1HTD	SUPPLIES, EQUIPMENT Duracell Batteries OPERATING SUPPLIES Clorox Wipes	HDMI Cables, USB etc R 10/10/2023 Duracell Batteries R 10/10/2023	117.73 36.98	1536: 1536:	
100 4200-1230	SUPPLIES, EQUIPMENT	Clorox Wipes	25.81		494.41

A/P HISTORY CHECK REPORT

VENDOR SET: 01 City of Mounds View

BANK: APBNK US Bank

		CHECK		CHECK	CHECK CHECK
VENDOR I.D.	NAME	STATUS DATE	AMOUNT	DISCOUNT NO	STATUS AMOUNT
A6030	Amori con Frainconina Masti				
I-INV-149678	American Engineering Testi 2022-2023 Street Rehab	R 10/10/2023		153600	
485 4470-70			2 112 00	153629	2 172 00
405 4470-70	JU-J2J 2023 SIREET FRODECT PLESAT	VI VIZUZZ-ZUZJ Street Ken	3,113.00		3,113.00
A7117	Architect Mechanical, Inc.				
I-24591	Groveland Bldg Furnace Mai	nt. R 10/10/2023		153630	
100 4360-51	10 REPAIRS, BUILDINGS & GROUN	DS Groveland Bldg Furna	180.00		
I-24592	Hillview Park Furnace Mair			153630	
100 4360-51	10 REPAIRS, BUILDINGS & GROUN	NDS Hillview Park Furnac	180.00		
I-24593	Lambert Park Furnace Maint	. R 10/10/2023		153630	
100 4360-51	10 REPAIRS, BUILDINGS & GROUN		180.00		
I-24594	Random Park Furnace Maint.			153630	
100 4360-51			180.00		720.00
	,				120100
B3045	Brian Beeman				
I-2023092692	92 Mileage, Cell Phone Expens	se R 10/10/2023		153631	
230 4650-38		Mileage	74.67		
230 4650-31	00 TELEPHONE	Cell Phone	50.00		124.67
B4000	Beisswenger's Do It Best				
I-782384	PW #711 Water for Batterie	es R 10/10/2023		153632	
700 4823-12	30 SUPPLIES, EQUIPMENT	PW #711 Water for Ba	5.07		5.07
B4055	Barbara Benesch				
I-2023100493	00 M.B Retirement	R 10/10/2023		153633	
100 4160-16	00 OPERATING SUPPLIES	M.B Retirement	93.86		
1-2023100493	01 M.B Retirement	R 10/10/2023		153633	
100 4160-16	00 OPERATING SUPPLIES	M.B Retirement	152.90		246.76
B4905	City of Blaine				
I-6630	lst Half Fire Bond:2013A,2	2018A R 10/10/2023		153634	
100 4210-80	10 DEBT, PRINCIPAL	lst Half Fire Bond:2	57,737.50		
100 4210-80	20 DEBT, INTEREST	1st Half Fire Bond:2	3,162.00		60,899.50
C0075	CMI, Inc.				
I-8060659	DMT Breath Mouth Pieces	R 10/10/2023		153635	
100 4200-16	00 OPERATING SUPPLIES	DMT Breath Mouth Pie	101.17		101.17
C0080	Center for Energy and Env:	ironm			
I-22873	Through 6-30-2023, 7801 L	LR R 10/10/2023		153636	
230 1280	NOTES RECEIVABLE	7801 Long Lake Road-	8,301.00		
230 4650-52	10 HOUSING PROGRAMS	Origination Fee: Kre	750.00		9,051.00

#### VENDOR SET: 01 City of Mounds View

A/P HISTORY CHECK REPORT

BANK: APBNK US Bank

		CHECK			CHECK	CHECK	CHECK
VENDOR I.D.	NAME	STATUS DATE	AMOUNT	DISCOUNT	NO	STATUS	AMOUNT
C1470	Cardmember Service	D 10/10/2022			150605		
I-202310049309	Ads, Memberships etc.	R 10/10/2023	0.07		153637		
252 4732-3420	ADVERTISING	Meta Posts	9.27				
252 4730-3420	ADVERTISING	Meta Posts	159.16				
252 4732-3420	ADVERTISING	Meta Posts	15.84				
252 4732-3420	ADVERTISING	Meta Posts	46.91				
252 4730-3420	ADVERTISING	Meta Posts	128.09				
730 4823-3630	TRAINING & CONFERENCES	St Cloud Fall Expo	30.00				
100 4465-3630	TRAINING & CONFERENCES	St Cloud Fall Expo	30.00				
100 4470-3630	TRAINING & CONFERENCES	St Cloud Fall Expo	60.00				
700 4823-3630	TRAINING & CONFERENCES	St Cloud Fall Expo	60.00				
100 4360-3630	TRAINING & CONFERENCES	St Cloud Fall Expo	90.00				
100 4410-3630	TRAINING & CONFERENCES	St Cloud Fall Expo	30.00				
252 4732-3420	ADVERTISING	Meta Posts	37.25				
252 4730-3420	ADVERTISING	Meta Posts	185.20				
252 4732-3420	ADVERTISING	Meta Posts	27.55				
100 4160-3420	ADVERTISING	Police Advertising	807.00				
100 4200-3630	TRAINING & CONFERENCES	FBINA NW Annual Conf	275.00				1,991.27
C3255	Central Rental						
I-1-610932	Tent-Ardan Storm Pond Mtg	R 10/10/2023			153638		
745 4415-4010	RENTAL, EQUIPMENT	Tent-Ardan Storm Pon	359.99				359.99
C4510	Cintas - Chicago						
I-4168135357	Mats & Towels	R 10/10/2023			153639		
100 4360-2410	MAINTENANCE; MATS, TOWELS, MOPS		5.68		102029		
100 4410-2410	MAINTENANCE ; MATS , TOWELS , MOPS		0.44				
100 4460-2410	MAINTENANCE ; MATS , TOWELS , MOPS		0.15				
100 4465-2410	MAINTENANCE; MATS, TOWELS, MOPS		1.84				
100 4470-2410	MAINTENANCE; MATS, TOWELS, MOPS		3.43				
100 4472-2410	MAINTENANCE ; MATS , TOWELS , MOPS						
100 4475-2410			3.13				
252 4350-2410	MAINTENANCE ; MATS , TOWELS , MOPS		0.85				
700 4823-2410	MAINTENANCE ; MATS , TOWELS , MOPS MAINTENANCE ; MATS , TOWELS , MOPS		2.84				
			3.69				
700 4825-2410 730 4823-2410	MAINTENANCE ; MATS , TOWELS , MOPS		1.84				
	MAINTENANCE ; MATS , TOWELS , MOPS		10.10				
745 4415-2410	MAINTENANCE ; MATS , TOWELS , MOPS		2.14				
745 4417-2410	MAINTENANCE ; MATS , TOWELS , MOPS		0.73				
I-4168569544	Uniforms & Clothing	R 10/10/2023			153639		
100 4360-2400	UNIFORM & CLOTHING	Uniforms & Clothing	25.72				
100 4410-2400	UNIFORM & CLOTHING	Uniforms & Clothing	2.44				
100 4460-2400	UNIFORMS & CLOTHING	Uniforms & Clothing	0.81				
100 4465-2400	UNIFORMS & CLOTHING	Uniforms & Clothing	5.82				
100 4470-2400	UNIFORMS & CLOTHING	Uniforms & Clothing	10.01				
100 4472-2400	UNIFORMS & CLOTHING	Uniforms & Clothing	9.19				
100 4475-2400	UNIFORMS & CLOTHING	Uniforms & Clothing	2.44				
252 4350-2400	UNIFORM & CLOTHING	Uniforms & Clothing					
700 4823-2400	UNIFORM & CLOTHING	Uniforms & Clothing	12.92				

VENDOR SET: 01 City of Mounds View

BANK: APBNK US Bank

				CHECK			CHECK	CHECK	CHECK
VENDOR	I.D.	NAME	STATUS	DATE	AMOUNT	DISCOUNT	NO	STATUS	AMOUNT
C4510		Cintas - Chicago CONT							
	1-4168569544	Uniforms & Clothing	R 10/	10/2023			153639		
	700 4825-2400	UNIFORM & CLOTHING	Uniforms &	Clothing	8.73				
	730 4823-2400	UNIFORM & CLOTHING	Uniforms &	Clothing	20.83				
	745 4415-2400	UNIFORM & CLOTHING	Uniforms &	Clothing	7.10				
	745 4417-2400	UNIFORM & CLOTHING	Uniforms &	Clothing	10.38				
	1-4168843998	Gray Mats for CH/PD	R 10/	10/2023			153639		
	100 4160-1600	OPERATING SUPPLIES	Gray Mats :	for CH/PD	50.19				
	I-4168844042	Mats & Towels	R 10/	10/2023			153639		
	100 4360-2410	MAINTENANCE; MATS, TOWELS, MOPS,	EMats & Tow	els	13.35				
	100 4410-2410	MAINTENANCE; MATS, TOWELS, MOPS,	EMats & Tow	els	1.04				
	100 4460-2410	MAINTENANCE; MATS, TOWELS, MOPS,	EMats & Tow	els	0.35				
	100 4465-2410	MAINTENANCE; MATS, TOWELS, MOPS,	EMats & Tow	els	4.33				
	100 4470-2410	MAINTENANCE; MATS, TOWELS, MOPS,	EMats & Tow	els	8.06				
	100 4472-2410	MAINTENANCE; MATS, TOWELS, MOPS,	EMats & Tow	els	7.37				
	100 4475-2410	MAINTENANCE; MATS, TOWELS, MOPS,	EMats & Tow	els	1.99				
	252 4350-2410	MAINTENANCE; MATS, TOWELS, MOPS,	EMats & Tow	els	6.67				
	700 4823-2410	MAINTENANCE; MATS, TOWELS, MOPS,	EMats & Tow	els	8.67				
	700 4825-2410	MAINTENANCE; MATS, TOWELS, MOPS,	EMats & Tow	els	4.33				
	730 4823-2410	MAINTENANCE; MATS, TOWELS, MOPS,	EMats & Tow	els	23.74				
	745 4415-2410	MAINTENANCE; MATS, TOWELS, MOPS,	EMats & Tow	els	5.03				
	745 4417-2410	MAINTENANCE; MATS, TOWELS, MOPS,	EMats & Tow	els	1.73				
	I-4169277125	Uniforms & Clothing	R 10/	10/2023			153639		
	100 4360-2400	UNIFORM & CLOTHING	Uniforms &	Clothing	27.14				
	100 4360-2400	UNIFORM & CLOTHING	Uniforms &	Clothing					
	100 4410-2400	UNIFORM & CLOTHING	Uniforms &	Clothing	2.58				
	100 4460-2400	UNIFORMS & CLOTHING	Uniforms &	Clothing	0.86				
	100 4465-2400	UNIFORMS & CLOTHING	Uniforms &	Clothing	6.14				
	100 4470-2400	UNIFORMS & CLOTHING	Uniforms &	Clothing	10.56				
	100 4472-2400	UNIFORMS & CLOTHING	Uniforms &	Clothing	9.70				
	100 4475-2400	UNIFORMS & CLOTHING	Uniforms &	Clothing	2.58				
	252 4350-2400	UNIFORM & CLOTHING	Uniforms &	Clothing					
	700 4823-2400	UNIFORM & CLOTHING	Uniforms &	Clothing	13.63				
	700 4825-2400	UNIFORM & CLOTHING	Uniforms &	Clothing	9.21				
	730 4823-2400	UNIFORM & CLOTHING	Uniforms &	Clothing	21.98				
	745 4415-2400	UNIFORM & CLOTHING	Uniforms &	Clothing	7.49				
	745 4417-2400	UNIFORM & CLOTHING	Uniforms &	Clothing	10.95				412.92
C5855		Comcast							
	1-202310049302	9-18 to 10-17-23 BackupDialer	R 10/	10/2023			153643		
	700 4823-3030	OTHER PROFESSIONAL SERVICES	9-18 to 10	-17-23 Bac	46.91				46.91
C6970		J. P. Cooke Co.							
	I-798838	Custom Check Stamp, NZ GB	R 10/	10/2023			153644		
	100 4160-1600	OPERATING SUPPLIES	Custom Che	ck Stamp,	45.75				45.75

A/P HISTORY CHECK REPORT

VENDOR SET: 01 City of Mounds View

BANK: APBNK US Bank

VENDOR	I.D.	NAME	STATUS	CHECK DATE	AMOUNT	DISCOUNT	CHECK NO	CHECK STATUS	CHECK AMOUNT
D2515	I-10698786986 100 4160-1230	Dell Marketing L.P. CD N.Henly, Bldg Official SUPPLIES, EQUIPMENT	R 10/1 CD N.Henly,	10/2023 , Bldg Off	1,016.38		153645		1,016.38
F1010	I-1-9017870 100 4465-1230	Factory Motor Parts Co. PW #446 Oil Filter SUPPLIES, EQUIPMENT	R 10/1 PW #446 Oil	l0/2023 L Filter	10.02		153646		10.02
F1050	I-MNSPR189703 100 4360-1230 I-MNSPR189725	Fastenal Company Greenfield Park Install Equip SUPPLIES, EQUIPMENT Greenfield Playground Install	Greenfield	LO/2023 Park Inst LO/2023	60.62		153647 153647		
F2056	100 4360-1230 I-3298-148477	SUPPLIES, EQUIPMENT First Call PW #647 Headlight Bulb	Greenfield R 10/1	Playgroun	18.62		153648		79.24
	745 4417-1230 I-3298123454 100 4465-1600	SUPPLIES, EQUIPMENT Balance after Credits on Inv. OPERATING SUPPLIES	PW #647 Hea R 10/2 Balance aft	10/2023	23.97 53.16		153648		77.13
F6560	I-457223-00 100 4380-1200	Forestry Suppliers, Inc. Paint, Tape for Tree Marking SUPPLIES, LANDSCAPING	R 10/3 Paint, Tape	10/2023 a for Tree	159.46		153649		159.46
G8020	I-9634817705 700 4823-1220	Grainger PW #709 Workshop Vise SUPPLIES, VEHICLES	R 10/2 PW #709 Wor	10/2023 rkshop Vis	106.41		153650		186.41
H4045	I-28123147 100 4360-1210	Hirshfield's, Inc. Addition to Splash Pad Bldg SUPPLIES, BUILDINGS & GROUNDS		10/2023 o Splash P	169.83		153651		169.83
Н7302	I-767055288 485 4470-7050	Home Depot Pro - Dallas 20 Mailboxes S. of Cty Rd I CONSTRUCTION	R 10/3 20 Mailbox	10/2023 es S. of C	400.00		153652		400.00
10126	I-R241080853:01 100 4465-5120	I State Truck Center PW#445 Steering Shaft Replace REPAIRS, VEHICLES	d R 10/3 PW#445 Stee	10/2023 ering Shaf	1,764.20		153653		1,764.20
12005	I-0069189-IN 100 4200-5130 I-0069731-IN 100 4200-5130	IDC Automatic, LLC Quote Sally Port Door Repair REPAIRS, EQUIPMENT Garage Door Maintenance REPAIRS, EQUIPMENT	Quote Sall	10/2023	75.00 251.00		153654 153654		326.00

A/P HISTORY CHECK REPORT

VENDOR SET: 01 City of Mounds View BANK: APBNK US Bank

VENDOR	I.D.	NAME	STATUS	CHECK DATE	AMOUNT	DISCOUNT	CHECK	CHECK STATUS	CHECK
L5013		Sarah Le Voir							
	1-202310039296	FMH Prop Mgr Retire.Flowers	R 10,	/10/2023			153655		
	100 4200-3070	COPS EVENTS	FMH Prope	rty Mgr Ret	17.17				17.17
L5074		Liberty Tire Recycling, LLC							
	I-258273 <b>4</b>	Recycling Tires	R 10,	/10/2023			153656		
	290 4420-3530	REFUSE COLLECTION	Recycling	Tires	237.50				237.50
L5081		Libby Low Office D A							
TOOT	I-757	Libby Law Office, P.A. Sept Facility Expansion	R 10,	/10/2023			153657		
	480 4160-3030	OTHER PROFESSIONAL SERVICES		lity Expans	5,000.00		103021		5,000.00
	400 4100 5050	OTHER TROPEDUTORAL DERVICED	Sept ract.	LICY Expans	5,000.00				5,000.00
L7650		Loffler Companies, Inc.							
	1-4479917	Copier Repair	R 10,	/10/2023			153658		
	700 4823-5130	REPAIRS, EQUIPMENT	Copier Rep	pair	103.06				
	730 4823-5130	REPAIRS, EQUIPMENT	Copier Rep	pair	103.07				206.13
M0300		MMNTB							
	I-202310039297	AmericInn August Hotel Tax	R 10	/10/2023			153659		
	100 4653-3045	CONTRACTUAL N. METRO CONF BUR	EAmericInn	August Hot	3,633.69			:	3,633.69
M0900		MTI Distributing, Inc.							
	I-1404978-00	PW #319 Outsource Repair	R 10	/10/2023			153660		
	100 4360-1220	SUPPLIES, VEHICLES	PW #319 O	utsource Re	352.50				352.50
M1.503		Martin Marietta							
	I-40364633	Skin Coat @ Edgewood & MV Blv	rd R 10	/10/2023			153661		
	100 4470-1240	SUPPLIES, STREETS	Skin Coat	<pre>@ Edgewood</pre>	218.10				
	1-40490087	Pothole Fill	R 10	/10/2023			153661		
	100 4470-1240	SUPPLIES, STREETS	Pothole F	ill	40.71				258.81
M2100		McClellan Sales, Inc.							
	I-017612	Gloves for Vactor & Van	R 10	/10/2023			153662		
	730 4823-1600	OPERATING SUPPLIES	Gloves fo	r Vactor &	44.20				44.20
M3505		Menards - Blaine							
10000	I-57556	Well #3 Plant 1 Landscape	R 10	/10/2023			153663		
	700 4823-1210	SUPPLIES, BUILDING & GROUNDS			71.98		133005		
	1-57562	2023 Street Projects Paint		/10/2023	/1.50		153663		
	485 4470-7050-325	2023 STREET PROJECT PLESANT V			55.92		100000		
	1-57643	Soccer Net Repairs		/10/2023	55152		153663		
	100 4360-1600	OPERATING SUPPLIES	Soccer Ne	t Repairs	76.63				
	I-57867	Park Bldgs Cleaning		/10/2023			153663		
	100 4360-1210	SUPPLIES, BUILDINGS & GROUNDS			80.53				
	I-57909	Splash Pad Cleaning/Staining		/10/2023			153663		
	100 4360-1600	OPERATING SUPPLIES	Splash Pa	d Cleaning	141.36				
	I-57964	Repair Silverview Soccer Net:	s R 10	/10/2023			153663		
	100 4360-1600	OPERATING SUPPLIES	Repair Si	lverview So	61.78				
	1-58203	Park Bldg Cleaning	R 10	/10/2023			153663		

A/P HISTORY CHECK REPORT

PAGE: 8

VENDOR SET: 01 City of Mounds View BANK: APBNK US Bank

VENDOR I.D.	NAME	CHECK STATUS DATE	AMOUNT	CHECK DISCOUNT NO	CHECK CHECK STATUS AMOUNT
М3505	Menards - Blaine CONT				
I-58203	Park Bldg Cleaning	R 10/10/2023		153663	
100 4360-1210	SUPPLIES, BUILDINGS & GROUNDS	3 Park Bldg Cleaning	170.46		658.66
M5300	Midney Ford Company				
I-794696	Midway Ford Company PD #202 CV Shaft, Retainer et	- P 10/10/2022		150665	
100 4465-1220	SUPPLIES, VEHICLES		101.20	153665	
1-794711	PD #202 Oxygen Sensors	PD #202 CV Shaft, Re R 10/10/2023	101.20	153665	
100 4465-1220	SUPPLIES, VEHICLES	PD #202 Oxygen Senso	155.87	122002	
1-794763	PD #131 V-Belt, Tensioner, et		155.67	153665	
100 4465-1220	SUPPLIES, VEHICLES	PD #131 V-Belt, Tens	422.85	155005	
I-794869	PD #202 Nut	R 10/10/2023	422.00	153665	
100 4465-1220	SUPPLIES, VEHICLES	PD #202 Nut	0.68	100000	680.60
	•				555.00
М5607	Midwest Machinery Co				
I-9775479	PW #321 Tire & Rim Shaft	R 10/10/2023		153666	
100 4360-1220	SUPPLIES, VEHICLES	PW #321 Tire & Rim S	219.88		219.88
м5730	MN Occupational Health				
<b>I-439980</b>	Preplacement Exam, Drug Scree	en R 10/10/2023		153667	
100 4160-3030	OTHER PROFESSIONAL SERVICES	Preplacement Exam, D	585.00		585.00
M7163	Minnesota Canine Consulting,	T			
I-1702	K9 Continuing Education/Train			153668	
100 4200-3630	TRAINING & CONFERENCES	K9 Continuing Educat	2,500.00	123009	2 500 00
100 4200 5050		Ky continuing Educat	2,500.00		2,500.00
M7960	Minnesota/Wisconsin Playgroum	nd			
1-2023380	Playground Chips @ 3 Parks	R 10/10/2023		153669	
100 4360-1600	OPERATING SUPPLIES	Playground Chips @ 3	3,100.00		3,100.00
M7969	Minute Maker Secretarial				
I-M1765	9-25-23 CC Mtg	R 10/10/2023		153670	
100 4100-3030	OTHER PROFESSIONAL SERVICES	9-25-23 CC Mtg	196.75		196.75
N5825	North Suburbar Wabaaaa Garra	÷ -			
N5825 I-076-092023F	North Suburban Tobacco Compl:			152671	
100 4160-3030	Compliance Results w/Officia OTHER PROFESSIONAL SERVICES	ls R 10/10/2023 Compliance Results w	472.00	153671	
100 4100 5050	OTHER PROPERSIONAL SERVICES	compilance Results w	472.00		472.00
N7007	Northland Temporaries				
I-856683	Weekend Date 9-17-23 Janitor	R 10/10/2023		153672	
252 4730-3030	OTHER PROFESSIONAL SERVICES	Weekend Date 9-17-20	438.75		438.75
					_
N8525	Nystrom Publishing Co.				
I-47064	MVCC Project,Postcard Postag	e R 10/10/2023		153673	
480 4160-3030	OTHER PROFESSIONAL SERVICES	MVCC Project, Postca	2,301.95		2,301.95

VENDOR SET: 01 City of Mounds View

## BANK: APBNK US Bank

VENDOR	I.D.	NAME	STATUS	CHECK DATE	AMOUNT	DISCOUNT	CHECK NO	CHECK STATUS	CHECK AMOUNT
05013		Advanced Elements Operational							
	I-1645	9-1-23 to 8-31-24 Renewal	R 10/	10/2023			153674		
	700 4823-3030	OTHER PROFESSIONAL SERVICES	9-1-23 to	8-31-24 So	5,000.00				5,000.00
P1000		PLEAA							
	1-202309269294	A.Bostrom Fall Training		10/2023			153675		
	100 4200-3630	TRAINING & CONFERENCES		Fall Train	40.00				
	I-202309269295 100 <b>4</b> 200-3630	H.Kenow Fall Training TRAINING & CONFERENCES		10/2023	40.00		153675		~ ~ ~
	100 4200-3630	TRAINING & CONFERENCES	H.Kenow Fa	ll Trainin	40.00				80.00
₽6750		Pomp's Tire Service - Milwauk	e						
	I-210674838	PW #314 Deck Tire	R 10/	10/2023			153676		
	100 4360-1220	SUPPLIES, VEHICLES	PW #314 De	ck Tire	45.12				45.12
P7000		PRECISION LANDSCAPE & TREE, I	N						
	I-87490	Tree Removal-Hazard SV Trail		10/2023			153677		
	100 4300-3520	TREE REMOVAL	Tree Remov		2,586.00				
	I-87491	Storm Damaged Tree Removal		10/2023			153677		
	100 4380-3520	TREE REMOVAL	Greenfield	l Park Tree	3,900.00				6,486.00
R2055		Rainbow Treecare Companies							
12000	I-471765	SV Park Ash Injection	R 10/	10/2023			153678		
	100 4380-3030	OTHER PROFESSIONAL SERVICES		sh Injectio	97.50		1000/0		97.50
									57100
R3000		Ramsey County							
	I-Package #1587026	Doc#T2760683, Deputy #408	R 10/	/10/2023			153679		
	100 4180-3030	OTHER PROFESSIONAL SERVICES	7830 Sprin	ng Lake Roa	46.00				46.00
R3560		Recycle Technologies, Inc.							
	1-239320	Bulb Recycling	R 10,	/10/2023			153680		
	290 4420-3530	REFUSE COLLECTION	Bulb Recyc	ling	20.43				20.43
<b>S1030</b>		Safe Step LLC							
81030	1-4112	Sidewalk Joint Repairs	R 10/	/10/2023			153681		
	100 4470-3030	OTHER PROFESSIONAL SERVICES			2,975.63		100001		2,975.63
				,	_,				
S2400		City of St. Paul							
	I-IN55545	PDI Course Leading w.o Rank	R 10,	/10/2023			153682		
	100 4200-3630	TRAINING & CONFERENCES	PDI Course	e Leading w	750.00				750.00
S5000		Signarama							
	I-INV-40592	New Hodges Park Sign	R 10,	/10/2023			153683		
	100 4360-5110	REPAIRS, BUILDINGS & GROUNDS	New Hodge:	s Park Sign	2,009.70				2,009.70

VENDOR SET: 01 City of Mounds View

BANK: APBNK US Bank

VENDOR	τņ	NAME	STATUS	CHECK DATE		DIGOIDIM	CHECK	CHECK	CHECK
VENDOR	1.0.		STATUS	DATE	AMOUNT	DISCOUNT	NO	STATUS	AMOUNT
S8044		Stericycle, Inc							
	1-8004699088	Fall Clean Up 9-16-23	R 10/1	0/2023			153684		
	290 4420-3530	REFUSE COLLECTION	Fall Clean	Up 9-16-2	1,471.60				1,471.68
S8802		Streicher's - Minneapolis							
	I-I1656681	Gun Light: ProTax Rail Mount 2	2 R 10/1	0/2023			153685		
	100 4200-5130	REPAIRS, EQUIPMENT	Gun Light:	ProTax Ra	292.97				292.97
<b>T6020</b>		Traffix Graphix, Inc.							
	I-7205	PW #648 & #708 Lettering	R 10/1	0/2023			153686		
	745 4415-5120	REPAIRS, VEHICLES	PW #648 Let	tering	90.00				
	700 4823-5130	REPAIRS, EQUIPMENT	PW #708 Let	tering	90.00				180.00
T6105		Atlas Toyota Material Handlin	-						
	I-Y25907	PW#902 Service Oil, Filter et		.0/2023			153687		
	100 4465-5130	REPAIRS, EQUIPMENT	PW#902 Serv		207.34				
	I-Y25908	PW #902 Emission Test		.0/2023			153687		
	100 4465-5130	REPAIRS, EQUIPMENT	PW #902 Emi	ssion Tes	115.00				322.34
U7301		U. S. Postal Service							
	1-202310049306	3rd Qtr UB, Permit #4408	R 10/1	.0/2023			153688		
	700 4820-3300	POSTAGE	3rd Qtr UB,		700.00		100000		
	730 4820-3300	POSTAGE	3rd Qtr UB,		700.00				
	252 4732-3430	PRINTING	3rd Qtr UB,		700.00				2,100.00
									_,
U7925		Universal Athletic, LLC							
	1-130-0015103-01	Soccer Nets	R 10/1	0/2023			153689		
	100 4360-1600	OPERATING SUPPLIES	Soccer Nets	5	168.27				168.27
V4105		Verizon Wireless							
	1-9945208014	9-24-23 to 10-23-2023 Phone	R 10/1	.0/2023			153690		
	100 4130-3100	TELEPHONE	9-24-23 to	10-23-202	1.49CR				
	100 4180-3100	TELEPHONE	9-24-23 to	10-23-202	126.01				
	100 4200-3100	TELEPHONE	9-24-23 to	10-23-202	1,361.91				
	100 4360-3100	TELEPHONE	9-24-23 to	10-23-202	116.51				
	100 4410-3100	Telephone	9-24-23 to		123.60				
	100 4460-3100	Telephone	9-24-23 to		24,11				
	100 4465-3100	TELEPHONE	9-24-23 to		41.20				
	100 4470-3100	TELEPHONE	9-24-23 to		65.31				
	252 4350-3100	TELEPHONE	9-24-23 to		117.28				
	700 4823-3100	TELEPHONE	9-24-23 to		197.23				
	730 4823-3100	TELEPHONE	9-24-23 to		155,19				
	745 4415-3100	TELEPHONE	9-24-23 to	10-23-202	117.61				2,444.47

A/P HISTORY CHECK REPORT

VENDOR SET: 01 City of Mounds View BANK: APBNK US Bank

VENDOR I.D.	NAME	CHECK STATUS DATE	AMOUNT	DISCOUNT	CHECK	CHECK	CHECK
	MALL .	STATOS DATE	AMOUNT	DISCOUNT	NO	STATUS	AMOUNT
V5000	Viking Automatic Sprinkler Co	».					
I-1025-F300326	MVCC Annual Fire Monitoring	R 10/10/2023			153691		
252 4350-5110	REPAIRS, BUILDINGS & GROUNDS	MVCC Annual Fire Mon	625.00				625.00
W3010	Wrap Technologies, Inc.						
I-INV1630	Officer Knitter Training	R 10/10/2023			153692		
100 4200-3630	TRAINING & CONFERENCES	Officer Knitter Trai	389.00				389.00
X6000	Xcel Energy						
I-202310039298	8-16 to 9-17-23 Silverview Pk	R 10/10/2023			153693		
100 4360-3210	ELECTRICITY	8-16 to 9-17-23 Silv	157.20		100000		
I-202310049307	Service 8-16-23 to 9-17-23	R 10/10/2023			153693		
252 4350-3210	ELECTRICITY	Community Center-Ele	2,625.88				
252 4350-3220	NATURAL GAS	Community Center-Gas	328.60				
100 4460-3220	NATURAL GAS	City Hall-Gas	475.67				
100 4360-3210	ELECTRICITY	Greenfield Park/Tenn	96.30				
700 4823-3220	NATURAL GAS	Well #4-Gas	8.67				
700 4823-3220	NATURAL GAS	Well #6-Gas	0.15				
255 4350-3210	ELECTRICITY	Lakeside Shelter-Ele	82.45				
100 4360-3210	ELECTRICITY	Silver View Park-Ele	284.10				
730 4823-3210	ELECTRICITY	Lift Station #1-Elec	99.87				
700 4825-3210	ELECTRICITY	Booster Station Load	6,892.82				
740 4416-3210	ELECTRICITY	Street Light-8228 Sp	17.51				
700 4825-3210	ELECTRICITY	Well #5, Electric	1,193.74				
100 4360-3210	ELECTRICITY	Random Park Electric	115.10				
700 4823-3220	NATURAL GAS	Booster Station-Gas	55.02				
700 4825-3210	ELECTRICITY	Well #6 Load-Electri	3,826.91				
700 4823-3220	NATURAL GAS	Well #5-Gas	1.49				
100 4475-3250	ELECTRICTY-TRAFFIC LIGHTS	Traffic Sig2234 Hw	50.61				
700 4823-3220	NATURAL GAS	Well #3-Gas	12,95CR				
700 4823-3220	NATURAL GAS	Well #2-Gas	8.06				
100 4475-3250	ELECTRICTY-TRAFFIC LIGHTS	Traff.Sig2800 Hwy.	132.77				
700 4825-3210	ELECTRICITY	Well #4-Elec.	61.93				
255 4350-3210	ELECTRICITY	Lakeside Park, 3030	34.05				
730 4823-3210	ELECTRICITY	Lift Station #2	69.28				
700 4825-3210	ELECTRICITY	Well #1-Electric	5,554.37				
100 4460-3210	ELECTRICITY	City Hall-Electric	2,157.76				
700 4825-3210	ELECTRICITY	Well #2-Electric	238.04				
100 4360-3210	ELECTRICITY	Warming House-Electr	18.97				
252 4350-3210	ELECTRICITY	Community Center-Ele	4,351.93				
100 4460-3210	ELECTRICITY	City Hall-Electric	37.37				
100 4475-3250	ELECTRICTY-TRAFFIC LIGHTS	Traffic Sig2399 Hw	49.43				
100 4360-3210	ELECTRICITY	Hillview Park Warmin	126.76				
100 4360-3220	NATURAL GAS	Hillview Park Warmin	3.25				
100 4475-3250	ELECTRICTY-TRAFFIC LIGHTS	Traffic Sig2428 Hw	52.34				
100 4360-3220	NATURAL GAS	Random Park-Gas	8.89				
100 4360-3210	ELECTRICITY	2815 Ardan-Electric	107.38				
100 4360-3220	NATURAL GAS	2815 Ardan-Gas	3.71				

VENDOR SET: 01 City of Mounds View

-	Mounds View						
BANK: APBNK US Bank							
DATE RANGE: 0/00/0000 THRU	99/99/9999						
		CHECK			CHECK	CHECK	CHECK
VENDOR I.D.	NAME	STATUS DATE	AMOUNT	DISCOUNT	NO	STATUS	AMOUNT
X6000	Xcel Energy CONT						
1-202310049307	Service 8-16-23 to 9-17-23	R 10/10/2023			153693		
100 4360-3210	ELECTRICITY	5590 Quincy StElec	47.61		133033		
740 4416-3210	ELECTRICITY	2650 Hwy.10-Electric	105.26				
740 4416-3210	ELECTRICITY	2530 Hwy.10-Electric	100.37				
740 4416-3210	ELECTRICITY	2383 Hwy.10-Electric	61.45				
740 4416-3210	ELECTRICITY	2699 Hwy.10-Electric	79.20				
740 4416-3210	ELECTRICITY	2221 Hwy.10-Electric	68.71				
740 4416-3210	ELECTRICITY	2551 Highway 10-Elec	69.92				
740 4416-3210	ELECTRICITY	2547 Highway 10-Elec	66.83				
100 4360-3210	ELECTRICITY	Lambert Park-5324 Ja	350.92				
100 4360-3220	NATURAL GAS	Lambert Park-5324 Ja	3.57				
100 4360-3220	NATURAL GAS	8303 Groveland-Gas	15.65				
100 4475-3250	ELECTRICTY-TRAFFIC LIGHTS	Traffic Signal-5510	53,28				
740 4416-3210	ELECTRICITY	2378 Mounds View Blv	68.17				
740 4416-3210	ELECTRICITY	2440 Mounds View Blv	58.67				
740 4416-3210	ELECTRICITY	2805 Mounds View Blv	29.12				
740 4416-3210	ELECTRICITY	2150 Cty Rd H	86.35				
100 4460-3210	ELECTRICITY	2466 Bronson Dr. (PW	1,410.22				
100 4460-3220	NATURAL GAS	2466 Bronson Dr (PW	13.23				
100 4200-3210	ELECTRICITY	8303 Groveland Siren	15.22				
100 4360-3210	ELECTRICITY	2401 MV Blvd Electri	730,72				
730 4823-3210	ELECTRICITY	5374 Raymond Ave-Gas	18.29				
100 4200-3210	ELECTRICITY	Sirens	28.61				
740 4416-3210	ELECTRICITY	Street Lighting	7,215.73				
I-202310049308	9-8-23 to 9-17-23 Street Lig				153693		
740 4416-3210	ELECTRICITY	9-8-23 to 9-17-23 St	14.92			4	10,028.33

A/P HISTORY CHECK REPORT

Z0500		Z&K Avdiu, Inc.		
	I-039153	MVCC & CH Window Cleaning R 10/10/2023	153697	
	252 4350-3030	OTHER PROFESSIONAL SERVICES MVCC Window Cleaning 524.00		
	100 4460-5110	REPAIRS, BUILDINGS & GROUNDS CH Window Cleaning 548.00		1,072.00
Z2050		Benjamin Zender		
	T 00000000000			

I-202309269293	FBI Conference Hotel, Meal	R 10/10/2023		153698
100 4200-3630	TRAINING & CONFERENCES	FBI Conference Hotel	345.28	345.28

* * TOTALS *	* *	NO	INVOICE AMOUNT	DISCOUNTS	CHECK AMOUNT
REGULAR CHECKS:		71	171,565.51	0.00	171,565.51
HAND CHECKS:		0	0.00	0.00	0.00
DRAFTS:		0	0.00	0.00	0.00
EFT:		0	0.00	0.00	0.00
NON CHECKS:	-	0	0.00	0.00	0.00
VOID CHECKS:		0 VOID DEBITS	0.00		
		VOID CREDITS	0.00 0.00	0.00	

TOTAL ERRORS: 0

BANK: APBNK US Bank

VENDOR SET: 01 City of Mounds View

DATE RANGE: 0/00/0000 THRU 99/99/9999

G/L ACCOUNT	NAME	AMOUNT
100 3235	KENNEL LICENSE	45.00
100 4100-3030	OTHER PROFESSIONAL SERVICES	196.75
100 4130-3100	TELEPHONE	1.49C
100 4160-1230	SUPPLIES, EQUIPMENT	1,016.38
100 4160-1600	OPERATING SUPPLIES	379.68
100 4160-3030	OTHER PROFESSIONAL SERVICES	1,057.00
100 4160-3420	ADVERTISING	807.00
100 4180-3030	OTHER PROFESSIONAL SERVICES	46.00
100 4180-3100	TELEPHONE	126.01
100 4200-1230	SUPPLIES, EQUIPMENT	25.81
100 4200-1600	OPERATING SUPPLIES	281.17
100 4200-3070	COPS EVENTS	17.17
100 4200-3100	TELEPHONE	1,361.91
100 4200-3210	ELECTRICITY	43.83
100 4200-3630	TRAINING & CONFERENCES	4,339.28
100 4200-5130	REPAIRS, EQUIPMENT	1,004.39
100 4210-8010	DEBT, PRINCIPAL	57,737.50
100 4210-8020	DEBT, INTEREST	3,162.00
100 4360-1210	SUPPLIES, BUILDINGS & GROUNDS	420.82
LOO 4360-1220	SUPPLIES, VEHICLES	617.50
LOO 4360-1230	SUPPLIES, EQUIPMENT	384.05
LOO 4360-1600	OPERATING SUPPLIES	3,548.04
LOO 4360-2400	UNIFORM & CLOTHING	52.86
LOO 4360-2410	MAINTENANCE; MATS, TOWELS, MOPS, E	19.03
100 4360-3100	TELEPHONE	116.51
100 4360-3210	ELECTRICITY	2,035.14
100 4360-3220	NATURAL GAS	35.07
LOO 4360-3630	TRAINING & CONFERENCES	90.00
100 4360-5110	REPAIRS, BUILDINGS & GROUNDS	2,729.70
100 4380-1200	SUPPLIES, LANDSCAPING	159.46
100 4380-3030	OTHER PROFESSIONAL SERVICES	97.50
100 4300-3520	TREE REMOVAL	6,486.00
100 4410-2400	UNIFORM & CLOTHING	5.02
100 4410-2410	MAINTENANCE; MATS, TOWELS, MOPS, E	1.48
100 4410-3100	Telephone	123.60
100 4410-3630	TRAINING & CONFERENCES	30.00
100 4460-2400	UNIFORMS & CLOTHING	1.67
100 4460-2410	MAINTENANCE; MATS, TOWELS, MOPS, E	0.50
100 4460-3100	Telephone	24.11
100 4460-3210	ELECTRICITY	3,605.35
100 4460-3220	NATURAL GAS	488.90
100 4460-5110	REPAIRS, BUILDINGS & GROUNDS	548.00
100 4465-1220	SUPPLIES, VEHICLES	680.60
100 4465-1230	SUPPLIES, EQUIPMENT	10.02
100 4465-1600	OPERATING SUPPLIES	53.16
100 4465-1800	UNIFORMS & CLOTHING	11.96

 10/05/2023
 10:05 AM

 VENDOR SET:
 01
 City of Mounds View

 BANK:
 APBNK
 US Bank

DATE RANGE: 0/00/0000 THRU 99/99/9999

3/L	ACCOUNT	NAME	AMOUNI
	4465-2410	MAINTENANCE; MATS, TOWELS, MOPS, E	6.17
	4465-3100	TELEPHONE	41.20
	4465-3630	TRAINING & CONFERENCES	30.00
	4465-5120	REPAIRS, VEHICLES	1,764.20
	4465-5130	REPAIRS, EQUIPMENT	322.34
	4470-1240	SUPPLIES, STREETS	258.81
	4470-2400	UNIFORMS & CLOTHING	20.57
100	4470-2410	MAINTENANCE; MATS, TOWELS, MOPS, E	11.49
100	4470-3030	OTHER PROFESSIONAL SERVICES	2,975.63
00	4470-3100	TELEPHONE	65.31
00	4470-3630	TRAINING & CONFERENCES	60.00
00	4472-2400	UNIFORMS & CLOTHING	18.89
100	4472-2410	MAINTENANCE; MATS, TOWELS, MOPS, E	10.50
100	4475-2400	UNIFORMS & CLOTHING	5.02
100	4475-2410	MAINTENANCE; MATS, TOWELS, MOPS, E	2.84
100	4475-3250	ELECTRICTY-TRAFFIC LIGHTS	338.43
100	4653-3045	CONTRACTUAL N. METRO CONF BURE	3,633.69
		*** FUND TOTAL ***	103,586.53
230	1280	NOTES RECEIVABLE	8,301.00
230	4650-3100	TELEPHONE	50.00
230	4650-3800	MILEAGE & PARKING	74.6
230	4650-5210	HOUSING PROGRAMS	750.00
		*** FUND TOTAL ***	9,175.67
252	4350-1230	SUPPLIES, EQUIPMENT	108.50
252	4350-2410	MAINTENANCE; MATS, TOWELS, MOPS, E	9.5
252	4350-3030	OTHER PROFESSIONAL SERVICES	524.00
252	4350-3100	TELEPHONE	117.28
252	4350-3210	ELECTRICITY	6,977.8
252	4350-3220	NATURAL GAS	328.6
252	4350-5110	REPAIRS, BUILDINGS & GROUNDS	625.00
252	4730-1230	SUPPLIES, EQUIPMENT	228.1
252	4730-3030	OTHER PROFESSIONAL SERVICES	438.7
252	4730-3420	ADVERTISING	472.4
252	4732-1230	SUPPLIES, EQUIPMENT	94.9
252	4732-3420	ADVERTISING	136.8
252	4732-3430	PRINTING	700.0
		*** FUND TOTAL ***	10,761.8
255	4350-3210	ELECTRICITY	117.3
		*** FUND TOTAL ***	117.3
290	4420-3530	REFUSE COLLECTION	1,729.6
		*** FUND TOTAL ***	1,729.6

VENDOR SET: 01 City of Mounds View

BANK: APBNK US Bank

DATE RANGE: 0/00/0000 THRU 99/99/9999

G/L ACCOUNT	NAME	AMOUNT
460 4200-3030	OTHER PROFESSIONAL SERVICES	615.00
	*** FUND TOTAL ***	615.00
480 4160-3030	OTHER PROFESSIONAL SERVICES	7,301.95
	*** FUND TOTAL ***	7,301.95
485 4470-7050	CONSTRUCTION	400.00
485 4470-7050-325	2023 STREET PROJECT PLESANT VI	3,168.92
	*** FUND TOTAL ***	3,568.92
700 1152	UTILITY DELQ. RECIEVABLE	380.88
700 4820-3300	POSTAGE	700.00
700 4823-1210	SUPPLIES, BUILDING & GROUNDS	71.98
700 4823-1220	SUPPLIES, VEHICLES	186.41
700 4823-1230	SUPPLIES, EQUIPMENT	5.07
700 4823-2400	UNIFORM & CLOTHING	26.55
700 4823-2410	MAINTENANCE; MATS, TOWELS, MOPS, E	12.36
700 4823-3030	OTHER PROFESSIONAL SERVICES	5,046.91
700 4823-3100	TELEPHONE	197.23
700 4823-3220	NATURAL GAS	60.44
700 4823-3630	TRAINING & CONFERENCES	60.00
700 4823-5130	REPAIRS, EQUIPMENT	193.06
700 4825-2400	UNIFORM & CLOTHING	17.94
700 4825-2410	MAINTENANCE; MATS, TOWELS, MOPS, E	6.17
700 4825-3210	ELECTRICITY	17,767.81
	*** FUND TOTAL ***	24,732.81
730 4820-3300	POSTAGE	700.00
730 4823-1600	OPERATING SUPPLIES	44.20
730 4823-2400	UNIFORM & CLOTHING	42.81
730 4823-2410	MAINTENANCE; MATS, TOWELS, MOPS, E	33.84
730 4823-3100	TELEPHONE	155.19
730 4823-3210	ELECTRICITY	187.44
730 4823-3630	TRAINING & CONFERENCES	30.00
730 4823-5130	REPAIRS, EQUIPMENT	103.07
	*** FUND TOTAL ***	1,296.55
740 4416-3210	ELECTRICITY	0,042.21
	*** FUND TOTAL ***	8,042.21
745 4415-2400	UNIFORM & CLOTHING	14.59
745 4415-2410	MAINTENANCE; MATS, TOWELS, MOPS, E	7.17
745 4415-3100	TELEPHONE	117.61
745 4415-4010	RENTAL, EQUIPMENT	359.99
745 4415-5120	REPAIRS, VEHICLES	90.00
745 4417-1230	SUPPLIES, EQUIPMENT	23.97

10/05/2023 10:05 AM VENDOR SET: 01 City of Mounds View BANK: APBNK US Bank

DATE RANGE: 0/00/0000 THRU 99/99/9999

G/L ACCOUNT		NAME	AMOUNT		
745 4417-240	00	UNIFORM & CLOTHING	21.33		
745 4417-241	.0	MAINTENANCE; MATS, TOWELS, MOPS,	E 2.46		
		*** FUND TOTAL ***	637.12		
	NO		INVOICE AMOUNT	DISCOUNTS	CHECK AMOUNT
VENDOR SET: 01 BANK: APBNK TOTALS:	71		171,565.51	0.00	171,565.51
BANK: APBNK TOTALS:	71		171,565.51	0.00	171,565.51
REPORT TOTALS:	71		171,565.51	0.00	171,565.51



City of Mounds View Staff Report

То:
From:
Item Title/Subject:

Honorable Mayor and City Council Rayla Sue Ewald, Human Resource Director Resolution 9813, Approving the Promotion of Jeremy Hellpap to the Position of Deputy Police Chief

## Background:

The Police Department has an immediate need to fill the Deputy Police Chief position with the promotion of Jeremy Hellpap to Deputy Chief.

## Discussion:

In April 2023, Chief Nate Harder retired from the Mounds View Police Department. Deputy Chief Ben Zender was promoted to the Chief of Police position, leaving the Deputy Chief position vacant. A promotional process was conducted in September, with Investigator Jeremy Hellpap being selected for promotion to the position of Deputy Chief.

Mr. Hellpap successfully passed the required testing procedures, which included an oral board, and an assessment and interview with Dr. Laura Pendergrass at Martin McAlister.

Staff and the HR Committee support the Chief of Police selection of Mr. Hellpap for the Deputy Chief position. And, request a promotion date of October 9, 2023 with compensation following the City's 2023 pay plan:

Start	6 Months	<mark>1 Year</mark>	2 Year	3 Year	4 Year
STEP 1	STEP 1.5	STEP 2	STEP 3	STEP 4	STEP 5
\$48.61	\$50.13	<mark>\$51.65</mark>	\$54.68	\$57.72	\$60.76

## **Recommendation:**

Staff recommends City Council approval of Resolution 9813 a resolution authorizing the promotion of Jeremy Hellpap to Deputy Police Chief. Deputy Chief Hellpap will be at Step 2 \$51.65 and subject to a six month probationary period. Deputy Chief Hellpap will advance to Step 3 one year from the promotion date.

Respectfully submitted,

Rayla Sue Ewald Human Resource Director

Attachment(s): Resolution 9813

**The Mounds View Vision** *A Thriving Desirable Community* 

# **RESOLUTION NO. 9813**

# CITY OF MOUNDS VIEW COUNTY OF RAMSEY STATE OF MINNESOTA

# APPROVING THE PROMOTION OF JEREMY HELLPAP TO THE POSITION OF DEPUTY POLICE CHIEF

**WHEREAS**, the City Council has approved a promotion to fill the vacancy of Deputy Police Chief in the Police Department, and the City of Mounds View has approved the procedures to fill these vacancies, and;

**WHEREAS**, the approved hiring procedures consist of training and experience scoring, oral board interview, a psychological and leadership assessment, and;

**WHEREAS**, the Chief of Police recommends that Mr. Hellpap be appointed to the position of Deputy Police Chief.

**NOW, THEREFORE, BE IT RESOLVED** that the City Council of the City of Mounds View, Ramsey County, Minnesota does hereby appoint Jeremy Hellpap to the position of Deputy Police Chief effective October 9, 2023 at Step 2 of the 2023 pay plan (\$51.65/hour) and subject to six month probationary period. Deputy Chief Hellpap will advance to Step 3 one year from the promotion date.

Adopted this 9<sup>th</sup> day of October, 2023.

Gary Meehlhause, Acting Mayor

ATTEST:

Nyle Zikmund, City Administrator

(seal)



Item No: 5.C. Meeting Date: October 9, 2023 Type of Business: Consent Agenda Administrator Review\_\_\_\_\_

# City of Mounds View Staff Report

To: From: Item Title/Subject: Honorable Mayor and City Council Rayla Sue Ewald, Human Resource Director Resolution 9807 Authorizing a Recruitment Process for Ice Rink Attendants

## Introduction:

On March 26, 2001, the City Council adopted Resolution 5546, which describes the procedure for hiring Seasonal Employees. This resolution created a standardized hiring process for all seasonal positions.

## **Discussion:**

City Council approved the hiring of seasonal Ice Rink Attendants beginning in 2020 after the Parks and Recreation Department was formed. Resolution 5546 requires the approval of seasonal staff take place six (6) weeks prior to the actual hiring.

Staff is requesting to fill up to 10 part-time seasonal Ice Rink Attendant positions. Employment is anticipated to begin mid-December and work until the ice begins to thaw. The City's ice skating rinks are located within Hillview and Lambert Parks. New Ice Rink Attendants will be paid \$13.00 per hour, and returning employees will be paid \$13.50 per hour. Each seasonal employee may work up to 20 hours per week and not exceed 119 consecutive calendar days (17 weeks of employment). If necessary a range of \$13 - \$15 will be set.

## Strategic Plan Strategy/Goal:

Create a culture where employees desire to work.

# Financial Impact:

None.

## **Recommendation:**

Staff recommends approval of Resolution 9807 Authorizing a Recruitment Process for Ice Rink Attendants.

Rayla Sue Ewald Human Resource Director

Attachment(s):

1) Resolution NO. 9807 Authorizing a Recruitment Process for Ice Rink Attendants

## **RESOLUTION NO. 9807**

## CITY OF MOUNDS VIEW COUNTY OF RAMSEY STATE OF MINNESOTA

## RESOLUTION AUTHORIZING A RECRUITMENT PROCESS FOR ICE RINK ATTENDANTS

**WHEREAS**, Resolution 5546 requires that seasonal positions must be approved by the Mounds View City Council; and

**WHEREAS**, staff is requesting to fill up to 10 part-time seasonal Ice Rink Attendant positions to begin mid-December 2023 and conclude when outdoor skating season ends; and

WHEREAS, Ice Rink Attendants will work at Hillview and Lambert Parks; and

WHEREAS, the hourly wage range will be \$13.00 - \$15.00 for new hires; and,

WHEREAS, each Ice Rink Attendant may work up to 20 hours per week.

**NOW, THEREFORE, BE IT RESOLVED** by the City Council of the City of Mounds View, Ramsey County, Minnesota as follows:

- 1. The 2023 2024 Ice Rink Attendant seasonal recruitment process is approved for a total of 10 positions. These positions would start approximately mid-December 2023 and terminate in mid-to late-February 2024 (weather dependent).
- 2. Ice Rink Attendants will work at Hillview and Lambert Park ice rinks and warming houses.
- 3. Ice Rink Attendant seasonal positions will be filled with new hires starting in a range of \$13.00 \$15.00 per hour.
- 4. Each Ice Rink Attendant may work up to 20 hours per week. The duration of the Ice Rink Attendant position shall not exceed 119 calendar days.

Adopted this 9<sup>th</sup> day of October, 2023.

Gary Meehlhause, Acting Mayor

ATTEST:

Nyle Zikmund, City Administrator

(SEAL)



City of Mounds View Staff Report

To:Honorable Mayor and City CouncilFrom:Nyle Zikmund, City AdministratorItem Title/Subject:Public Hearing:Consideration of Resolution 9808, a Chicken-KeepingLicense Request from Saif Alnabi, 7624 Spring Lake Road

**Introduction:** Chapter 90.005 of the Mounds View Code allows limited and controlled raising and keeping of chickens and/or ducks on properties zoned R-1, Single Family. (Ordinance 903). Saif Alnabi has submitted an application to raise and keep chickens on his property.

**Discussion:** The applicant, Saif Alnabi, has submitted an application to raise and keep chickens on his property located at 7624 Spring Lake Road. The City Code allows for up to twelve chickens at one time and requires that backyard areas within which the chickens roam be fenced. Mr. Alnabi has indicated that he plans to raise and keep eight chickens. The chickens will have a designated area in a fenced rear yard. The submitted site plan indicates that the chicken coop will have the required minimum 20 foot setbacks from all property lines. It appears Mr. Alnabi meets all requirements of Chapter 90.005.

In accordance with Chapter 90.0005, initial applications shall be considered by the City Council after holding a public hearing. Approval of renewal applications are done administratively unless the City has received substantial complaints or related violations have been documented during the previous year.

As required, staff has published a public hearing notice in the September 25, 2023, edition of the Twin Cities Pioneer Press, the City's official newspaper. In addition, as required, notices were mailed to residents within 350 feet of the subject property.

Mr. Alnabi has indicated that he and his wife will be present at the City Council Meeting/Public Hearing.

**Strategic Plan Strategy/Goal:** Our ordinance and this application are consistent with the Vision Statement, "...welcoming a desirable destination to all ages and cultures...and a place where residents can live, work and play."

## Financial Impact: None

**Recommendation:** Staff recommends opening this public hearing for public comment and approval of Resolution 9808 approving a chicken-keeping license for Saif Alnabi. This is an annual license, January 1 to December 31. Staff is requesting that you extend the expiration date of this license to December 31, 2024 instead of 2023.

Respectfully submitted,

## Nyle Zikmund

# **RESOLUTION NO. 9808**

# CITY OF MOUNDS VIEW COUNTY OF RAMSEY STATE OF MINNESOTA

# RESOLUTION APPROVING A CHICKEN-KEEPING LICENSE FOR SAIF ALNABI, 7624 SPRING LAKE ROAD

**WHEREAS,** the Mounds View City Code, Chapter 90.005, allows limited and controlled raising and keeping of chickens and/or ducks on properties zoned R-1, Single Family Residential; and

**WHEREAS,** Saif Alnabi has submitted an application, with an approved site plan, and the appropriate fees to keep and raise chickens on his property located at 7624 Spring Lake Road; and

**WHEREAS,** Staff has reviewed the application and it appears to meet all requirements set forth in Chapter 90.005; and

**WHEREAS,** in accordance with Chapter 90.005, initial applications shall be considered by the City Council after holding a public hearing, which was held October 9, 2023.

**NOW, THEREFORE BE IT RESOLVED,** that the Mounds View City Council does hereby approve a Chicken-Keeping License for Saif Alnabi, 7624 Spring Lake Road, for no more than 12 chickens or 12 ducks or a combination of both;

**BE IT FURTHER RESOLVED** that this license may be revoked or denied by the City Council based on negligence, nuisance, or violation Chapter 90.005.

**BE IT FINALLY RESOLVED** that this license will expire December 31, 2024.

Adopted this 9<sup>th</sup> day of October, 2023.

Gary Meehlhause, Acting Mayor

ATTEST:

Nyle Zikmund, City Administrator

(Seal)

Assigned To: Barb Benesch

Due Date: Open

# **Chicken/Duck Keeping License Application**

Submitted by: Saif Alnabi

Submitted On: 2023-09-12 15:34:15

**Submission IP:** (50.237.61.66)

proxy-IP (raw-IP)

Status: Open

**Priority:** Normal

### Attachments

• <u>Coop Site Plan.jpg</u> - 2023-09-12 03:34:15 pm



# ANNUAL CHICKEN/DUCK-KEEPING LICENSE APPLICATION

2401 Mounds View Blvd. | Mounds View, MN 55112 (763) 717-4000 | Fax (763) 717-4019 info@moundsviewmn.org

Print

Valid from January 1 – December 31

Requirements relating to the keeping of chickens and ducks is located in Mounds View City Code Chapter 90.005. All permit holders are required to be familiar with the provisions of this chapter. In submitting a license application, the applicant declares that they meet the requirements for issue of said permit, and that such location will be operated in compliance with the adopted regulations and ordinances. All chicken & duck keeping licenses are valid from January 1 through December 31 of each year. The application fee will not be pro-rated and is non-refundable.

New Application \$100 (S Renewal Application \$30	•	Chickens	<b># of Chickens</b>	# of Ducks
* Applicant First Name	* Applicant Last Name	* Em	ail	
Saif	Alnabi	Aln	abi.s@hotmail.com	
		Valid E	Email Required	
Street Address	City		State	Zip Code
7624 Spring Lake Rd	Мо	unds View	Mn	55112

6125174754

### Ex. (123) 456-7890

# *If the applicant is not the owner of the property, please complete the section below:*

Owner Name	Street Address	Street Address City State Zip		
Safa Gamam	7624 Spring Lake Rd	Mounds view	Mn	55112
Phone 1		Email		
7632450756		safagamam@gmail.	com	
		Valid Email Required		

Revize Online Forms

PRIVACY NOTICE: I understand the information provided in this form may be considered private or confidential data. I further understand that I may not be required by law to provide such information. The purpose of providing such information is to aid the City in its determination on said application. I acknowledge that providing, or failing to provide, such information may affect the City's determination on said application. I understand this information will be made available to the City of Mounds View, its City Council, agents and representatives, as well as the Minnesota Department of Revenue, the Internal Revenue Service, or any other person or entity authorized by law to receive said information. I release the City of Mounds View from any and all liability for its receipt and use of data received pursuant to this application.

Applicant Signature	Date
Saif Alnabi	09/12/2023
	Format: MM/DD/YYYY
Owner Signature (if not applicant)	Date
Safa Gamam	09/12/2023
	Format: MM/DD/YYYY

### LIMIT OF 8 FEMALE CHICKENS OR DUCKS OR COMBINATION OF BOTH. THE KEEPING OF ROOSTERS OR DRAKES IS PROHIBITED.

- Public Hearing Required for New Applications. The City will notify you of the date and time of the hearing. Your attendance at the meeting is recommended.
- Site Plan Showing Coop Setbacks from Property Lines is Required for New Applications

### Upload Site Plan

Choose File No file chosen

### **REQUIREMENTS FOR KEEPING AND RAISING CHICKENS AND DUCKS**

### **Chicken and Duck Permit Requirements:**

- 1. Located on single-family residential properties only
- 2. Limit of a total of 12 chickens and/or ducks

3. New chicken/duck keeping permits require a public hearing (notices will be mailed to all property owners with 350 feet of applicant's property) and approval by the City Council

4. Annual renewal permits may be approved administratively unless there have been substantiated complaints or related violations during the previous year

5. Detailed site plan showing:

All existing structures on the property

Coop dimensions

Coop setbacks from all property lines and the house

6. Zoning permit if the coop will be a new structure. The coop must meet all accessory building requirements in Section 1106.06 of the Zoning Cod

No more than 3 accessory buildings are allowed per property (this includes all garages, sheds and coops) Maximum of 1,800 square feet total of accessory building per property.

### **Coop Structure and Bird Containment Requirements:**

1. Cool structures must be set back at least 20 feet from all property lines and the applicant's house,

2. Coop structures shall only be located in rear yards,

3. Backyard areas within which chickens or ducks are allowed to roam shall be fenced to confine the birds to applicant's property (zoning permit required for new fences).

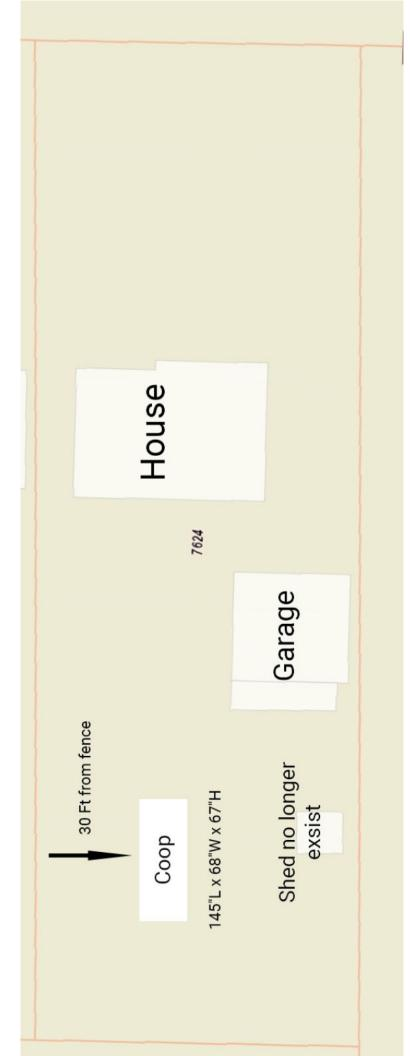
### **Additional Requirements:**

- 1. No roosters or drakes allowed,
- 2. No slaughtering or beheading of the birds is permitted,
- 3. Food shall be stored in a watertight, rodent-proof container.

Questions about Applications? Call 763-717-4018 Questions about Zoning Permits? Call 763-717-4022 Zoning Permits are available on the City's website at www.moundsviewmn.org

# Once your application is submitted and accepted by the City, you will automatically be sent an email to make payment. Thank You.

# 7624 Spring Lake Road - Site Plan





# **PUBLIC HEARING NOTICE**

CITY OF MOUNDS VIEW COUNTY OF RAMSEY STATE OF MINNESOTA

**NOTICE IS HEREBY GIVEN** that the Mounds View City Council will hold a public hearing on Monday, October 9, at 6:00 p.m. to consider a request from Saif Alnabi for a chicken-keeping license at 7624 Spring Lake Road. The property is legally known as SPRING LAKE PARK KNOLLS, RAMSEY COUNTY, MN, EX W 87 63/100 FT THE S 75 FT OF LOT ...S 75 FT OF LOTS 51 AND LOT 52.

No roosters or no more than eight chickens are allowed on the property.

Anyone wanting to comment on this matter may come to the meeting or contact City Administrator Nyle Zikmund. City staff will forward the comments to the City Council.

Phone:(763) 717-4001Email:nyle.zikmund@moundsviewmn.orgMail:2401 Mounds View Boulevard, Mounds View, MN 55112

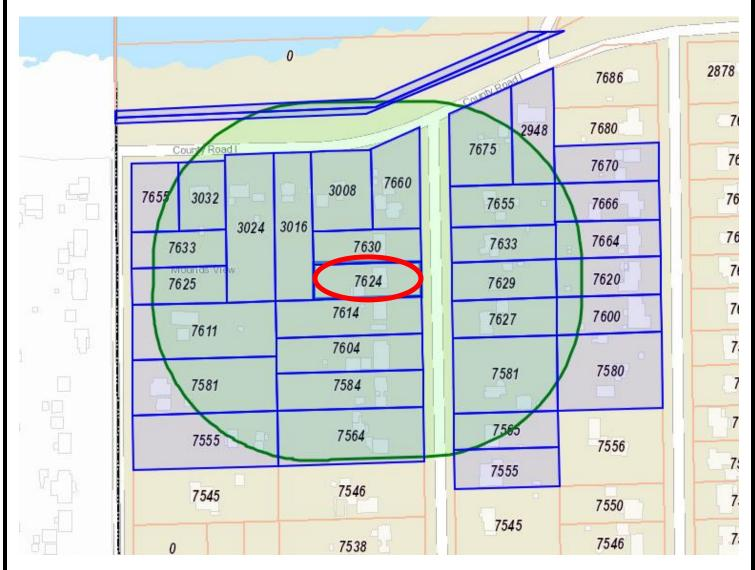
The City mailed this notice to all property owners within 350 feet of the subject property. This notice published Twin Cities Pioneer Press on Monday, September 25, 2023.

### **RESIDENTIAL CHICKEN-KEEPING LICENSE APPLICATION**



Applicant: Address: Public Hearing Date: Saif Alnabi 7624 Spring Lake Road Monday, October 9, 2023

Notices Mailed to Property Owners (Primary Tax Payers) within 350 feet of 7624 Spring Lake Road as shown below:





### STATE OF MINNESOTA)

COUNTY OF RAMSEY) ss.

CITY OF MOUNDS VIEW)

**AFFIDAVIT OF MAILING** NOTICE FOR PUBLIC HEARING

I, the undersigned, being the responsible party for this mailing, certify that on Tuesday, September 26, 2023, on behalf of said City, deposited in the United States Mail copies of the attached notice of a public hearing. It is regarding a request from Saif Alnabi for approval of a chicken-keeping license for the property located at 7624 Spring Lake Road. The notices were mailed in a sealed envelope with postage thereon fully prepaid and addressed to the following persons:

(See attached list)

There is delivery service by the U.S. Mail between the place of the mailing and the places so addressed.

IN WITNESS WHEREOF I have hereunto subscribed my name this 27<sup>th</sup> day of September, 2023.

Barb Benesch, Executive Administrative Assistant

State of Minnesota County of Ramsey

Subscribed and affirmed before be this  $27^{\#}$  day of <u>September</u>, 2023, by Barb Benesch, personally known to me, who acknowledged that she personally signed this document.

(SEAL/STAMP)



ANN T State of Minnesota **Commission Expires** January 31, 2027

PETER M HAWKINS JR 3008 COUNTY RD I MOUNDS VIEW MN 55112-4309

CHRISTOPHER J WHALEN 7630 SPRING LAKE RD MOUNDS VIEW MN 55112-3831

KATHLEEN A. MACRUNNELS TR 7670 KNOLLWOOD DR MOUNDS VIEW MN 55112-3823

THOMAS L JELLINGS 7581 PLEASANT VIEW DR MOUNDS VIEW MN 55112-3854

MEGAN THOMPSON 7614 SPRING LAKE RD MOUNDS VIEW MN 55112-3831

STEVEN A TISDALE 7664 KNOLLWOOD DR MOUNDS VIEW MN 55112-3823

BRENDA J STAMPER 7666 KNOLLWOOD DR SAINT PAUL MN 55112-3823

GERALD L GEISINGER 7555 SPRING LAKE RD MOUNDS VIEW MN 55112-3830

SCOTT D DREWITZ 7655 SPRING LAKE RD MOUNDS VIEW MN 55112-3832

BELLEPAR HOMES 7633 PLEASANT VIEW DR MOUNDS VIEW MN 55112-4309 COLIN HOULIHAN 7580 KNOLLWOOD DR MOUNDS VIEW MN 55112-3821

DERON THAMES 7600 KNOLLWOOD DR MOUNDS VIEW MN 55112-3823

MARK A JENSON 7564 SPRING LAKE RD MOUNDS VIEW MN 55112-3829

SUSANNE LEE WEATHERLY 7555 PLEASANT VIEW DR MOUNDS VIEW MN 55112-3854

RANDY MARTIN 7627 SPRING LAKE RD MOUNDS VIEW MN 55112-3832

CHARLES G SCHULTZ 7581 SPRING LAKE RD MOUNDS VIEW MN 55112-3830

JASMINE J ERBS 7633 SPRING LAKE RD NEW BRIGHTON MN 55112-3832

SAFA GAMAM 7624 SPRING LAKE RD MOUNDS VIEW MN 55112-3831

MARCUS CURTIS 7660 SPRING LAKE RD MOUNDS VIEW MN 55112-3831

BROCK LINDAHL 7611 PLEASANT VIEW DR MOUNDS VIEW MN 55112-3855 JAMES R HESSELGRAVE 7620 KNOLLWOOD DR MOUNDS VIEW MN 55112-3823

BRADLEY J LEIN PO BOX 466 SANDY UT 09049-0005

BOARD OF WATER COMM ST PAUL 1900 RICE ST MAPLEWOOD MN 55113-6810

JAMIE LEMKE 3016 COUNTY ROAD I MOUNDS VIEW MN 55112-4309

BARBARA A HAAKE TR 3024 COUNTY ROAD I MOUNDS VIEW MN 55112-4309

BRIAN A KADEN 7675 SPRINGLAKE RD MOUNDS VIEW MN 55112-3832

BRANDON J GREEN 7584 SPRING LAKE RD MOUNDS VIEW MN 55112-3829

MICHAEL T HEGLAND 7604 SPRING LAKE RD MOUNDS VIEW MN 55112-3831

CONRADO SANCHEZ LOPEZ 2948 COUNTY RD I MOUNDS VIEW MN 55112-4307

DOUGLAS R LYKKE 7565 SPRING LAKE RD MOUNDS VIEW MN 55112-3830 BOARD OF WATER COMM ST PAUL 1900 RICE ST MAPLEWOOD MN 55113-6810

ABIGAIL M MONTERMINI TR 7655 PLEASANT VIEW DR MOUNDS VIEW MN 55112-4309

BELDEN RIVER PROPERTIES LLC 3319 BELDEN DR MINNEAPOLIS MN 55418-1645

BELDEN RIVER PROPERTIES LLC 3319 BELDEN DR MINNEAPOLIS MN 55418-1645

# AFFIDAVIT OF PUBLICATION STATE OF MINNESOTA COUNTY OF RAMSEY

Kelly Blaiser, being duly sworn on oath, says: that she is, and during all times herein state has been, Multi-Media Sales Support of Northwest Publication, LLC., Publisher of the newspaper known as the Saint Paul Pioneer Press, a newspaper of General circulation within the City of St. Paul and the surrounding Counties of Minnesota and Wisconsin including Ramsey and Kanabec.

That the notice hereto attached was cut from the columns of said newspaper and was printed and published therein on the following date(s): **Monday, September 25, 2023** 

Newspaper Ref./AD Number#: \_71508605\_

Client/Advertiser: \_City of Mounds View

Kelly Blaiser Kelly Blaiser (Sep 25, 2023 11:36 CDT)

AFFIANT SIGNATURE

Subscribed and sworn to before me this <u>25th day of September, 2023</u>

**True Lee** 

023 11.46 CDT)

NOTARY PUBLIC

Ramsey County, MN My commission expires January 31, 2025



TRUE LEE NOTARY PUBLIC STATE OF MINNESOTA MY COMMISSION EXPIRES JANUARY 31, 2025 270 Legal Notices CITY OF MOUNDS VIEW COUNTY OF RAMSEY STATE OF MINNESOTA NOTICE IS HEREBY GIVEN that the Mounds View City Council will hold a public hearing on Monday, October 9, at 6:00 p.m. to consider a request from Saif Alnabi for a chicken-keeping license at 7624 Spring Lake Road. The property is legally known as SPRING LAKE PARK KNOLLS, RAMSEY COUNTY, MN, EX W 87 63/100 FT THE S 75 FT OF LOT ... S 75 FT OF LOTS 51 AND LOT 52. No roosters or no more than eight chickens are allowed on the property. If you have any questions about this meeting or if you want to make an appointment to review the application, please contact Nyle Zikmund, City Administrator, at 763.717.4001, nyle.zikmund@moundsvi ewmn.org or at 2401 Mounds View, MN, 55112. The City mailed this notice to all property. This notice published Twin Cities Pioneer Press on 09/25/2023. THIS PAGE LEFT BLANK INTENTIONALLY



Item No: 8.C. Meeting Date: October 9, 2023 Type of Business: Council Business Administrator Review:

City of Mounds View Staff Report

To: From: Item Title/Subject: Honorable Mayor and City Council Gayle Bauman, Finance Director **Public Hearing** to receive Public Input and pass upon Resolution 9809 Adopting a Special Assessment Levy for Delinquent Public Utility Accounts

A public hearing is scheduled for 6:00 P.M. or as soon thereafter to receive public input regarding the proposed assessment of delinquent public utility accounts. Individual notices of the meeting were sent by first class mail to the affected property owners on September 21, 2023. Attached is the full roll of assessment notices that were sent out. These are accounts that were delinquent as of September 1, 2023.

Some of the property owners already have paid or will pay the amount due by 5:00 P.M. on Monday, October 9, 2023 in order to avoid the \$35.00 administrative fee. Others will pay after the roll is certified Monday night, but before the roll is forwarded to Ramsey County. In that case, they will pay the total due, including the administrative fee.

Owners may prepay the assessment between October 10, 2023 and November 9, 2023 without paying additional interest. After that, interest at the rate of 5.5% will accrue from October 10, 2023 through the payment date. The interest rate and administrative fee were set by the City Council in Resolution 7135.

On or about December 4, 2023, we will forward the assessment roll, minus any prepayments, to Ramsey County for collection with the 2024 property taxes.

Respectfully submitted,

Gayle Bauman

Gayle Bauman

### **RESOLUTION NO. 9809**

### CITY OF MOUNDS VIEW COUNTY OF RAMSEY STATE OF MINNESOTA

### Adopting a Special Assessment Levy for Delinquent Public Utility Accounts

**WHEREAS,** pursuant to proper notice given as required by law, the City Council has met and heard and passed upon all objections to the proposed assessment for delinquent public utility accounts.

**NOW, THEREFORE, BE IT RESOLVED** by the City Council of the City of Mounds View that:

- 1. Such proposed assessment roll, a copy of which is attached hereto and made a part hereof, is accepted and shall constitute the special assessment against the lands named therein, and each tract of land therein is hereby found to be benefited by the public utility services in the amount of the assessment levied against it.
- 2. The assessments as adopted and confirmed shall be payable with ad valorem taxes in 2024 in one annual installment with interest thereon at five and one half (5.5) percent per annum, and shall bear interest on the entire assessment from October 10, 2023 through December 31, 2024.
- 3. The owner of any property so assessed may at any time prior to the certification of the assessment to the County Auditor pay the whole of the assessment, with interest accrued to the date of payment, to the City Treasurer, except that no interest shall be charged if the entire assessment is paid within 30 days from the adoption of this resolution; and the owner may, at any time thereafter, pay to the City Treasurer the entire amount of the assessment, with interest from the date of adoption of this resolution through the date of payment, such payment must be made before December 3<sup>rd</sup>, or interest will be charged through December of the succeeding year.
- 4. The City Administrator shall forthwith transmit a certified duplicate of this assessment to the County Auditor to be extended on the property tax lists of the county, and such assessments shall be collected and paid over in the same manner as other municipal taxes.

Adopted this 9<sup>th</sup> Day of October 2023.

Gary Meehlhause, Acting Mayor

(ATTEST)

Nyle Zikmund, City Administrator

(SEAL)

Certify To Taxes for 2024

Address 1	PIN	Account	Total
2440 Clearview Ave	083023320021	01-0350-00	1,580.31
2461 Clearview Ave	083023320013	01-0390-01	1,060.17
2466 Clearview Ave	083023320024	01-0400-01	860.00
5132 Eastwood Rd	073023440022	01-0800-01	683.00
2625 Louisa Ave	073023410073	01-1170-00	1,260.49
2456 County Rd H2	083023320005	02-0390-00	938.67
2462 Country Rd H2	083023320007	02-0400-01	309.96
5140 Greenwood Dr	073023440011	02-0680-02	1,062.12
5066 Irondale Rd	083023330073	02-0720-03	899.56
5069 Irondale Rd	083023330056	02-0750-01	829.96
5149 Irondale Rd	083023330034	02-0870-02	343.39
5219 Irondale Rd	083023320050	02-0930-01	1,082.73
5060 Long Lake Rd	083023330051	02-1080-01	299.11
2455 Woodale Dr	083023320045	02-1940-00	890.26
6917 Pleasant View Dr	073023330035	03-0030-02	516.61
3000 County Rd H2	073023320003	03-0340-01	443.01
5174 Longview Dr	073023420069	03-0860-00	455.38
5066 Red Oak Dr	073023430080	03-1150-01	599.95
5161 Red Oak Dr	073023420076	03-1300-02	444.55
5254 Red Oak Dr	073023420033	03-1470-01	1,261.85
5266 Red Oak Dr	073023420031	03-1490-02	460.34
6960 Silver Lake Rd	073023340036	03-1560-01	704.18
7280 Silver Lake Rd	073023310001	03-1600-02	1,040.54
2800 County Road H2	073023310002	03-1610-00	263.60
2908 Spring View Ln	073023340057	03-1640-02	888.11
2916 Spring View Ln	073023340026	03-1660-01	421.99
3017 Woodale Drive	073023320012	03-2000-02	2,268.45
5163 Longview Dr	073023420100	03-3035-01	730.34
7628 Greenfield Ave	083023210035	04-0360-03	930.62
7630 Greenfield Ave	083023210036	04-0370-04	739.38
5323 Jackson Dr	083023240011	04-0750-00	758.69
5446 Jackson Dr	083023120077	04-0930-02	347.64
2396 Pinewood Cir	053023340067	04-1070-02	424.41
5358 St Stephen St	083023240032	04-1510-02	755.87
5366 St Stephen St	083023240033	04-1530-01	377.30
5600 St Stephen St	053023340051	04-1750-02	806.97
2619 Ardan Ave	063023140053	05-0090-00	669.18
2764 Ardan Ave	063023130038	05-0210-01	1,338.30
2400 Laport Dr	053023240044	05-0820-01	1,176.10
2373 Sherwood Rd	053023240052	05-1130-00	280.24
2519 Sherwood Rd	053023230038	05-1260-00	331.19
7801 Woodlawn Dr	053023330032	05-1810-02	683.04
8080 Woodlawn Dr	053023320029	05-2070-02	1,074.25
5441 Adams St	083023120065	06-0090-03	692.06
5463 Adams St	083023120062	06-0120-00	393.89
2133 Belle Lane	083023110004	06-0200-03	1,025.61
2142 Belle Ln	083023110012	06-0230-00	644.18
2286 Bronson Dr 2294 Bronson Dr	083023130013 083023130014	06-0580-00 06-0590-00	278.73
5307 Clifton Dr	083023130014	06-0590-00	683.63 974.15
5357 Clifton Dr	083023140059	06-0650-00	1,113.88
5357 Clifton Dr	083023140052	06-0790-02	975.25
5380 Clifton Dr	083023140041	06-0860-02	645.33
2191 County Rd H2	083023130057	06-0920-02	707.53
	555520100007		101.00

2255 County Road H2         083023120028         06-1080-00         505.01           5434 Erickson Rd         083023120028         06-1080-00         505.01           5512 Erickson Rd         083023120018         06-1230-01         1,103.98           5447 Quincy St         083023120010         06-1710-01         1,042.86           2272 Lois Dr         053023420048         07-0470-02         412.49           2296 Lois Dr         053023420044         07-0470-02         412.49           2214 Oakwood Dr         05302340004         07-0530-03         933.26           2133 Diewood Dr         05302340007         07-1180-01         987.33           2133 Diewood Dr         05302340008         07-1520-02         702.61           2273 Pinewood Dr         05302340007         07-1180-01         1,146.93           5701 Quincy St         05302340007         07-1560-01         1,136.08           2147 Terrace Dr         05302340007         07-2140-00         518.53           2144 Terrace Dr         05302340006         07-2210-02         788.44           2236 Terrace Dr         05302340006         07-2210-02         788.44           2236 Terrace Dr         05302340006         08-003-00         663.66           8379 Fairchild A	Address 1	PIN	Account	Total
5512 Erickson Rd         083023120038         06-1230-01         271.18           2255 Lambert Ave         083023120010         06-1710-01         1,042.86           2272 Lois Dr         053023420044         07-0470-02         412.49           2296 Lois Dr         053023420044         07-0470-02         412.49           2296 Lois Dr         053023420044         07-0470-02         412.49           2296 Lois Dr         053023440041         07-0830-03         934.26           2114 Cakwood Dr         053023440080         07-1290-03         789.26           2133 Pinewood Dr         053023440080         07-1520-02         702.61           2173 Pinewood Dr         053023440071         07-1520-02         702.61           2174 Terrace Dr         053023440071         07-150-01         1,136.08           2174 Terrace Dr         05302340006         07-2010-02         788.44           2185 Terrace Dr         053023430076         07-223-03         1,114.43           7932 Fairchild Ave         06302310013         08-0020-00         218.20           7933 Fairchild Ave         063023210008         08-0400-01         676.89           8245 Pleasant View Dr         06302320047         08-2460-00         1,600.26           8387 P	2255 County Road H2	083023130048	06-1010-01	740.95
2255 Lambert Ave         083023130065         06-1420-00         1,103.98           5447 Quincy St         083023120010         06-1710-01         1,042.86           2272 Lois Dr         053023420044         07-0470-02         412.49           2296 Lois Dr         053023420044         07-0540-00         782.02           2174 Oakwood Dr         05302340007         07-0830-03         993.23           2215 Oakwood Dr         05302340007         07-1180-01         987.33           2333 Oakwood Dr         05302340008         07-1520-02         702.61           2275 Pinewood Dr         05302340008         07-1520-02         702.61           2737 Pinewood Dr         05302340007         07-1850-03         999.16           2156 Terrace Dr         05302340071         07-1990-01         1,136.08           2174 Terrace Dr         05302340076         07-210-02         788.44           2236 Terrace Dr         05302340076         07-210-02         788.44           2236 Terrace Dr         05302340076         07-2140-00         518.53           2244 Terrace Dr         05302340076         07-20303         1,114.43           7932 Fairchild Ave         06302310013         08-0400-01         676.89           93424 Fairchild Ave </td <td>5434 Erickson Rd</td> <td>083023120028</td> <td>06-1080-00</td> <td>505.01</td>	5434 Erickson Rd	083023120028	06-1080-00	505.01
5447 Quincy St         083023120010         06-1710-01         1,042.86           2272 Lois Dr         053023420044         07-0470-02         412.49           2296 Lois Dr         053023420044         07-0430-03         934.26           2214 Oakwood Dr         05302340007         07-0930-03         593.73           2215 Oakwood Dr         05302340007         07-1180-01         987.33           2333 Oakwood Dr         05302340008         07-1290-03         789.26           2265 Pinewood Dr         053023430084         07-1520-02         702.61           2273 Pinewood Dr         053023430084         07-1650-03         999.16           2158 Terrace Dr         053023430071         07-1650-03         999.16           2168 Terrace Dr         053023430071         07-2010-02         788.44           2236 Terrace Dr         053023430071         07-2140-00         518.53           2174 Terrace Dr         053023420056         08-0030-00         663.66           8379 Fairchild Ave         063023240058         08-0030-00         676.89           8424 Fairchild Ave         063023220040         08-2050-03         451.26           8387 Pleasant View Dr         063023220040         08-2050-03         615.26           8281 Sp	5512 Erickson Rd	083023120038	06-1230-01	271.18
2272 Lois Dr         053023420044         07-0470-02         412.49           2296 Lois Dr         053023420048         07-0830-03         934.26           2214 Oakwood Dr         053023430036         07-0920-03         593.73           2215 Oakwood Dr         053023430027         07-0930-00         467.73           2333 Oakwood Dr         053023440080         07-1180-01         987.33           2133 Pinewood Dr         053023440080         07-1520-02         702.61           2265 Pinewood Dr         053023440070         07-1180-01         1,146.93           5701 Quincy St         053023440073         07-1650-03         999.16           2158 Terrace Dr         053023430074         07-2140-01         518.53           2144 Terrace Dr         053023430076         07-2230-03         1,114.43           7932 Fairchild Ave         06302310013         88-0400-01         676.89           8424 Fairchild Ave         0630232120108         88-0400-01         676.89           8424 Fairchild Ave         063023220046         88-0400-01         676.89           8424 Fairchild Ave         063023220047         08-2460-00         141.42           8202 Groveland Rd         063023220047         08-2460-00         165.42	2255 Lambert Ave	083023130065	06-1420-00	1,103.98
2296 Lois Dr         053023420048         07-0540-00         782.02           2174 Oakwood Dr         053023440041         07-0830-03         934.26           2214 Oakwood Dr         053023430027         07-0920-03         593.73           2333 Oakwood Dr         053023440080         07-1290-03         789.26           2265 Pinewood Dr         053023440080         07-1520-02         702.61           2273 Pinewood Dr         05302340008         07-1520-03         999.16           2155 Terrace Dr         05302340071         07-1650-03         999.16           2158 Terrace Dr         05302340071         07-1590-01         1,136.08           2174 Terrace Dr         053023430074         07-2101-02         788.44           2236 Terrace Dr         053023430071         07-2140-00         518.53           2747 Terrace Dr         053023430071         07-2140-00         518.53           2747 Terrace Dr         053023420058         08-0020-0         218.20           7933 Fairchild Ave         063023210016         08-0400-01         676.89           8424 Fairchild Ave         063023220047         08-2460-00         1,600.26           8387 Pleasant View Dr         063023220047         08-2460-00         1,600.26	5447 Quincy St	083023120010	06-1710-01	1,042.86
2174 Oakwood Dr         053023440041         07-0830-03         934.26           2214 Oakwood Dr         053023430027         07-0930-00         467.73           2333 Oakwood Dr         05302340007         07-1180-01         987.33           2133 Pinewood Dr         05302340008         07-1290-03         789.26           2265 Pinewood Dr         05302340084         07-1520-02         702.61           2273 Pinewood Dr         053023410008         07-1650-03         999.16           2158 Terrace Dr         05302340071         07-1950-01         1,136.08           2174 Terrace Dr         053023430071         07-2140-02         788.44           2236 Terrace Dr         053023430076         07-2210-02         788.44           2237 Terrace Dr         053023420056         80-030-00         663.66           8379 Fairchild Ave         063023420056         80-030-00         663.66           8379 Fairchild Ave         063023210018         80-0400-01         676.89           8424 Fairchild Ave         063023220024         88-1800-01         550.42           8380 Pleasant View Dr         063023220041         88-2020-02         492.86           8387 Pleasant View Dr         063023220041         88-2030-01         361.52	2272 Lois Dr	053023420044	07-0470-02	412.49
2214 Oakwood Dr         053023430036         07-0920-03         593.73           2215 Oakwood Dr         053023430027         07-0330-00         467.73           2333 Oakwood Dr         053023440080         07-1290-03         789.26           2265 Pinewood Dr         053023430084         07-1520-02         702.61           2273 Pinewood Dr         053023440078         07-1650-03         999.16           2173 Pinewood Dr         053023440071         07-1950-01         1,136.08           2174 Terrace Dr         053023440071         07-1990-01         797.58           2184 Terrace Dr         053023430064         07-2140-00         518.53           2274 Terrace Dr         053023430076         07-2140-00         518.53           2274 Terrace Dr         053023430076         07-2230-03         1,114.43           7932 Fairchild Ave         063023210018         08-0400-01         676.89           8424 Fairchild Ave         063023210006         08-0450-02         1,414.24           8202 Groveland Rd         063023220024         08-100-01         550.42           8387 Pleasant View Dr         063023220044         08-2050-03         615.26           8281 Spring Lake Rd         063023240052         99.180-01         1,248.41 <tr< td=""><td>2296 Lois Dr</td><td>053023420048</td><td>07-0540-00</td><td>782.02</td></tr<>	2296 Lois Dr	053023420048	07-0540-00	782.02
2215 Oakwood Dr         053023430027         07-0930-00         467.73           2333 Oakwood Dr         053023440080         07-1290-03         789.26           2265 Pinewood Dr         053023430084         07-1520-02         702.61           2273 Pinewood Dr         053023430083         07-1520-02         702.61           2273 Pinewood Dr         053023440071         07-1650-03         999.16           2158 Terrace Dr         053023440071         07-1950-01         1,136.08           2174 Terrace Dr         053023430064         07-2010-02         788.44           2236 Terrace Dr         053023430076         07-2230-03         1,114.43           7932 Fairchild Ave         06302310013         08-0020-00         218.20           7933 Fairchild Ave         063023210016         08-0450-02         1,414.24           8242 Fairchild Ave         06302320036         08-0780-03         451.18           8245 Pieasant View Dr         063023220047         08-2020-02         492.86           8387 Pieasant View Dr         063023220047         08-2460-00         1,600.26           8493 Spring Lak Rd         06302320047         08-2460-00         1,600.26           8493 Spring Lak Rd         063023340065         09-0480-02         653.01 <td>2174 Oakwood Dr</td> <td>053023440041</td> <td>07-0830-03</td> <td>934.26</td>	2174 Oakwood Dr	053023440041	07-0830-03	934.26
2333 Oakwood Dr         053023340007         07-1180-01         987.33           2133 Pinewood Dr         053023440080         07-1290-03         789.26           2265 Pinewood Dr         053023430084         07-1520-02         702.61           2733 Pinewood Dr         053023410008         07-1540-01         1,146.93           5701 Quincy St         053023440071         07-1950-01         1,136.08           2144 Terrace Dr         053023440071         07-1990-01         797.58           2184 Terrace Dr         053023430071         07-2140-00         518.53           2274 Terrace Dr         053023430076         07-2230-03         1,114.43           7933 Fairchild Ave         06302310013         08-002-00         218.20           7933 Fairchild Ave         063023210016         08-0450-02         1,414.24           8202 Groveland Rd         063023220085         08-0780-03         451.18           8245 Pleasant View Dr         06302322004         08-180-01         550.42           8387 Pleasant View Dr         06302322001         08-280-02         492.86           8387 Pleasant View Dr         06302322001         08-280-01         1,600.26           8493 Spring Lak Rd         06302322001         08-280-01         1,602.26	2214 Oakwood Dr	053023430036	07-0920-03	593.73
2133 Pinewood Dr         053023440080         07-1290-03         789.26           2265 Pinewood Dr         053023430084         07-1520-02         702.61           2273 Pinewood Dr         053023430083         07-1550-03         999.16           2158 Terrace Dr         053023440071         07-1650-03         999.16           2174 Terrace Dr         053023440073         07-1990-01         797.58           2184 Terrace Dr         053023430076         07-2100-02         788.44           2236 Terrace Dr         053023430076         07-2210-03         1,114.43           7932 Fairchild Ave         063023420058         08-0030-00         663.66           8379 Fairchild Ave         06302320058         08-0030-00         663.66           8379 Fairchild Ave         06302320066         08-0450-02         1,414.24           8202 Groveland Rd         06302320085         08-2020-02         492.86           8387 Pleasant View Dr         06302320044         08-2050-03         615.26           8281 Spring Lake Rd         06302320004         08-2060-00         1,600.26           8493 Spring Lk Rd         063023340012         09-0180-01         1,248.41           7670 Groveland Rd         063023340012         09-0180-01         1,248.41	2215 Oakwood Dr	053023430027	07-0930-00	467.73
2265 Pinewood Dr         053023430084         07-1520-02         702.61           2273 Pinewood Dr         053023430083         07-1540-01         1,146.93           5701 Quincy St         053023440071         07-1650-03         999.16           2158 Terrace Dr         053023440073         07-1950-01         1,36.08           2174 Terrace Dr         053023430064         07-2010-02         788.44           2236 Terrace Dr         053023430071         07-2140-00         518.53           2274 Terrace Dr         053023430076         07-2230-03         1,114.43           7933 Fairchild Ave         063023120108         08-0020-00         218.20           7933 Fairchild Ave         063023210006         08-0450-02         1,414.24           8202 Groveland Rd         063023220024         08-1400-01         676.89           8424 Fairchild Ave         063023220046         08-0780-03         451.18           8245 Pleasant View Dr         063023220047         08-2020-02         492.86           8387 Pleasant View Dr         063023220047         08-2460-00         1,600.26           8493 Spring Lake Rd         063023220041         08-2460-00         1,600.26           8493 Spring Lake Rd         063023340052         09-0140-01         772.83		053023340007	07-1180-01	987.33
2273 Pinewood Dr         053023430083         07-1540-01         1,146.93           5701 Quincy St         053023410008         07-1650-03         999.16           2158 Terrace Dr         053023440071         07-1950-01         1,136.08           2174 Terrace Dr         053023440073         07-1990-01         797.58           2184 Terrace Dr         053023430071         07-2140-00         518.53           2274 Terrace Dr         053023430076         07-2230-03         1,114.43           7933 Fairchild Ave         06302310013         08-0020-00         218.20           7933 Fairchild Ave         06302321006         08-0400-01         676.89           8424 Fairchild Ave         06302321006         08-0400-01         676.89           8424 Fairchild Ave         0630232004         08-0400-01         676.89           8424 Fairchild Ave         0630232004         08-0400-01         50.42           8300 Pleasant View Dr         0630232004         08-020-02         492.86           8387 Pleasant View Dr         06302322004         08-2050-03         615.26           8281 Spring Lake Rd         0630232004         08-2050-03         615.26           8493 Spring Lake Rd         073023210029         09-0480-02         653.01 <tr< td=""><td></td><td></td><td></td><td></td></tr<>				
5701 Quincy St         053023410008         07-1650-03         999.16           2158 Terrace Dr         053023440071         07-1950-01         1,136.08           2174 Terrace Dr         053023430064         07-210-02         788.44           236 Terrace Dr         053023430076         07-2230-03         1,114.43           7932 Fairchild Ave         06302310013         08-0020-00         218.20           7933 Fairchild Ave         063023120108         08-0030-00         663.66           8379 Fairchild Ave         063023120108         08-0400-01         676.89           8424 Fairchild Ave         063023210016         08-0450-02         1,414.24           8202 Groveland Rd         06302320024         08-1800-01         550.42           8380 Pleasant View Dr         06302322004         08-2020-02         492.86           8387 Pleasant View Dr         06302322004         08-2050-03         615.26           8281 Spring Lak Rd         063023220047         08-2460-00         1,600.26           8493 Spring Lak Rd         063023340012         09-0510-03         474.63           715 Groveland Rd         073023240029         09-0480-02         653.01           7715 Groveland Rd         063023340052         09-1160-00         709.22 <td></td> <td></td> <td></td> <td></td>				
2158 Terrace Dr         053023440071         07-1950-01         1,136.08           2174 Terrace Dr         053023440073         07-1990-01         797.58           2184 Terrace Dr         053023430064         07-2010-02         788.44           2236 Terrace Dr         053023430076         07-2140-00         518.53           2274 Terrace Dr         053023430076         07-2230-03         1,114.43           7932 Fairchild Ave         06302310013         08-0020-00         218.20           7933 Fairchild Ave         063023120108         08-0400-01         676.89           8424 Fairchild Ave         06302320036         08-0780-03         451.18           8205 Croveland Rd         06302320036         08-0780-03         451.18           8245 Pleasant View Dr         06302320047         08-2050-03         615.26           8387 Pleasant View Dr         0630232001         08-2830-01         348.05           2849 Bronson Dr         073023210029         09-0480-02         653.01           7715 Groveland Rd         063023340052         09-1080-01         1,248.41           7670 Groveland Rd         063023340052         09-1160-00         709.22           7718 Knollwood Dr         073023210029         09-0480-02         653.01      <				
2174 Terrace Dr05302344007307-1990-01797.582184 Terrace Dr05302343007107-2010-02788.442236 Terrace Dr05302343007607-2230-031,114.437932 Fairchild Ave0630231001308-0020-00218.207933 Fairchild Ave06302342005808-0030-00663.668379 Fairchild Ave06302312010808-0400-01676.898424 Fairchild Ave0630232000608-0450-021,414.248202 Groveland Rd0630232002408-180-01550.428380 Pleasant View Dr06302322004508-2020-02492.868387 Pleasant View Dr06302322004408-2050-03615.268493 Spring Lake Rd06302322004708-2460-001,600.268493 Spring Lk Rd0630232200108-2830-01348.052849 Bronson Dr07302321002909-0480-0263.017715 Groveland Rd07302321002909-0480-0263.017715 Groveland Rd06302334001209-0510-03474.637821 Groveland Rd06302334005109-1160-00709.227718 Knollwood Dr0630234002909-1660-00725.857564 Spring Lake Rd07302322001809-1790-011,572.888120 Edgewood Dr06302341001510-0720-0073.917951 Greenwood Dr06302341001510-1060-0052.90.232096 Hillview Rd05302342004910-1580-03927.333021 Eastwood Rd06302314001511-0360-0075.157721 Greenwood Dr063023140015 <t< td=""><td></td><td></td><td></td><td></td></t<>				
2184 Terrace Dr05302343006407-2010-02788.442236 Terrace Dr05302343007107-2140-00518.532274 Terrace Dr05302343007607-2230-031,114.437932 Fairchild Ave0630231001308-0020-00218.207933 Fairchild Ave06302312010808-0030-00663.668379 Fairchild Ave06302321000608-0450-021,414.248202 Groveland Rd06302324003608-0780-03451.188245 Pleasant View Dr06302322004008-1800-01550.428387 Pleasant View Dr06302322004408-2050-03615.268281 Spring Lake Rd06302322004708-2460-001,600.268493 Spring Lk Rd06302322000108-2830-01348.052849 Bronson Dr07302321004509-0080-011,248.41770 Groveland Rd06302334001209-0510-03474.637821 Groveland Rd06302334005209-1160-00709.227718 Knollwood Dr06302334005109-1170-00434.257430 Spring Lake Rd07302322001809-1790-011,572.888120 Edgewood Dr06302341005110-1040-02404.077961 Greenwood Dr06302341001510-0720-00581.337951 Greenwood Dr06302341001510-1080-00529.232096 Hillview Rd05302342004910-1580-03927.338021 Eastwood Rd06302314001511-0360-00581.337951 Greenwood Dr06302314001511-0360-0057.138128 Edatord Rd063023140015 <td></td> <td></td> <td></td> <td></td>				
2236 Terrace Dr05302343007107-2140-00518.532274 Terrace Dr05302343007607-2230-031,114.437932 Fairchild Ave0630231001308-0020-00218.207933 Fairchild Ave06302312010808-0030-00663.668379 Fairchild Ave06302312010808-0400-01676.898424 Fairchild Ave06302321000608-0450-021,414.248202 Groveland Rd06302322003608-0780-03451.188245 Pleasant View Dr06302322008508-2020-02492.868387 Pleasant View Dr06302322004408-2050-03615.268493 Spring Lake Rd06302322004708-2460-001,600.268493 Spring Lake Rd06302321004509-0080-011,248.417670 Groveland Rd07302321002909-0480-02653.017715 Groveland Rd06302334001209-0510-03474.637821 Groveland Rd06302334005209-1160-00725.857564 Spring Lake Rd07302322002909-0820-011,115.567710 Knollwood Dr06302334005209-1170-00434.257430 Spring Lake Rd07302323002309-1160-00725.857564 Spring Lake Rd07302323002409-1790-011,572.888120 Edgewood Dr06302344005510-0830-00581.337951 Greenwood Dr0630234005510-0830-00581.337951 Greenwood Dr0630234004510-1270-00873.912299 Hillview Rd0530234004510-1270-00873.912299 Hillview Rd0				
2274 Terrace Dr05302343007607-2230-031,114.437932 Fairchild Ave06302331001308-0020-00218.207933 Fairchild Ave06302342005808-0030-00663.668379 Fairchild Ave06302312010808-0400-01676.898424 Fairchild Ave06302321000608-0450-021,414.248202 Groveland Rd0630232002408-0780-03451.188245 Pleasant View Dr0630232002408-1800-01550.428380 Pleasant View Dr06302322008508-2020-02492.868387 Pleasant View Dr0630232004708-2460-001,600.268493 Spring Lake Rd0630232200108-2830-01348.052849 Bronson Dr07302321002909-0480-02653.017715 Groveland Rd06302334001209-0510-03474.637821 Groveland Rd06302334005009-0160-00709.227718 Knollwood Dr06302334005109-1170-00434.257430 Spring Lake Rd07302322001809-1790-011,572.888120 Edgewood Dr06302341001410-1040-02404.0777961 Greenwood Dr06302341001510-186-00725.857564 Spring Lake Rd07302322001809-1790-011,572.888120 Edgewood Dr06302341001510-1060-005,290.232096 Hillview Rd05302342004910-1270-00873.912299 Hillview Rd05302342004910-1580-03927.338021 Eastwood Rd06302314001511-050-00705.178185 Eastwood Rd06302				
7932 Fairchild Ave06302331001308-0020-00218.207933 Fairchild Ave06302342005808-0030-00663.668379 Fairchild Ave06302312010808-0400-01676.898424 Fairchild Ave06302321000608-0450-021,414.248202 Groveland Rd0630232000608-0780-03451.188245 Pleasant View Dr0630232002408-1800-01550.428380 Pleasant View Dr06302322004408-2050-02492.868387 Pleasant View Dr06302322004408-2050-03615.268281 Spring Lake Rd06302322000108-2830-01348.052849 Bronson Dr07302321004509-0080-011,248.417670 Groveland Rd06302334001209-0510-03474.637821 Groveland Rd06302334005109-1050-02318.807395 Knollwood Dr07302321002909-0820-011,115.567710 Knollwood Dr06302334005109-1170-00434.257430 Spring Lake Rd07302323002209-1660-00725.857564 Spring Lake Rd07302323002309-1790-011,572.888120 Edgewood Dr06302341001510-0830-00581.337951 Greenwood Dr0630234005510-9170-00473.912299 Hillview Rd05302342004910-1580-03927.338021 Eastwood Rd06302314005510-1060-005,290.232096 Hillview Rd05302342004910-1580-03927.338021 Eastwood Rd0630231200711-1350-01783.51818 Red Oak Drive063				
7933 Fairchilld Ave06302342005808-0030-00663.668379 Fairchild Ave06302312010808-0400-01676.898424 Fairchild Ave06302321000608-0450-021,414.248202 Groveland Rd0630232002408-0780-03451.188245 Pleasant View Dr0630232002408-1800-01550.428380 Pleasant View Dr0630232004408-2050-03615.268281 Spring Lake Rd0630232004708-2460-001,600.268493 Spring Lk Rd06302321004509-0080-011,248.417670 Groveland Rd07302321002909-0480-02653.017715 Groveland Rd06302334001209-0510-03474.637821 Groveland Rd06302334005109-0820-011,115.567710 Knollwood Dr06302334005209-1160-00709.227718 Knollwood Dr06302334005209-1170-00434.257430 Spring Lake Rd0730232001209-1660-00725.857564 Spring Lake Rd0730232001209-1790-011,572.888120 Edgewood Dr05302334005510-0830-00581.337951 Greenwood Dr06302341001510-1060-005,290.232096 Hillview Rd05302342004910-1580-03927.338021 Eastwood Rd06302314005511-0540-00943.368281 Red Oak Drive06302314005511-0540-00943.368281 Red Oak Drive06302314005511-1650-00975.178185 Eastwood Rd06302314005511-0540-00943.368281 Red Oak Drive0				
8379 Fairchild Ave         063023120108         08-0400-01         676.89           8424 Fairchild Ave         063023210006         08-0450-02         1,414.24           8202 Groveland Rd         06302320024         08-1800-01         550.42           8380 Pleasant View Dr         06302320085         08-2020-02         492.86           8387 Pleasant View Dr         06302320047         08-2460-00         1,600.26           8493 Spring Lake Rd         06302320047         08-2460-00         1,600.26           8493 Spring Lk Rd         063023210045         09-0080-01         1,248.41           7670 Groveland Rd         073023210029         09-0480-02         653.01           7715 Groveland Rd         063023340012         09-0510-03         474.63           7821 Groveland Rd         063023340052         09-1160-00         709.22           7718 Knollwood Dr         07302320023         09-1660-00         725.85           7564 Spring Lake Rd         07302320018         09-1790-01         1,572.88           8120 Edgewood Dr         05302340055         10-0830-00         581.33           7951 Greenwood Dr         063023410015         10-060-00         725.85           7721 Greenwood Dr         063023410015         10-1060-00         5,290.23 <td></td> <td></td> <td></td> <td></td>				
8424 Fairchild Ave         063023210006         08-0450-02         1,414.24           8202 Groveland Rd         063023240036         08-0780-03         451.18           8245 Pleasant View Dr         06302320024         08-1800-01         550.42           8380 Pleasant View Dr         063023220085         08-2020-02         492.86           8387 Pleasant View Dr         063023220044         08-2050-03         615.26           8281 Spring Lake Rd         06302322001         08-2830-01         348.05           2849 Bronson Dr         073023210045         09-0080-01         1,248.41           7670 Groveland Rd         063023340012         09-0510-03         474.63           7821 Groveland Rd         063023340052         09-180-00         709.22           7718 Knollwood Dr         07302320022         09-0820-01         1,115.56           7430 Spring Lake Rd         07302320022         09-1660-00         725.85           7564 Spring Lake Rd         0730232001         89-1790-01         1,572.88           8120 Edgewood Dr         063023440055         10-0830-00         581.33           7951 Greenwood Dr         063023440055         10-0830-00         581.33           7951 Greenwood Dr         063023410015         10-1060-00         5,290.23<				
8202 Groveland Rd         063023240036         08-0780-03         451.18           8245 Pleasant View Dr         063023230024         08-1800-01         550.42           8380 Pleasant View Dr         063023220085         08-2020-02         492.86           8387 Pleasant View Dr         063023220044         08-2050-03         615.26           8281 Spring Lake Rd         06302322001         08-2460-00         1,600.26           8493 Spring Lk Rd         06302322001         08-2830-01         348.05           2849 Bronson Dr         073023210045         09-0080-01         1,248.41           7670 Groveland Rd         063023340012         09-0510-03         474.63           7821 Groveland Rd         063023340052         09-180-00         709.22           7718 Knollwood Dr         07302320022         09-0820-01         1,115.56           7710 Knollwood Dr         063023340051         09-1170-00         434.25           7430 Spring Lake Rd         07302320022         09-1660-00         725.85           7564 Spring Lake Rd         07302320014         10-0720-00         1,057.15           7721 Greenwood Dr         063023410015         10-1060-00         529.23           2096 Hillview Rd         053023440006         10-1270-00         873.91 <td></td> <td></td> <td></td> <td></td>				
8245 Pleasant View Dr06302323002408-1800-01550.428380 Pleasant View Dr06302322008508-2020-02492.868387 Pleasant View Dr0630232004408-2050-03615.268281 Spring Lake Rd0630232000108-2830-01348.052849 Bronson Dr07302321004509-0080-011,248.417670 Groveland Rd07302321002909-0480-02653.017715 Groveland Rd06302334001209-0510-03474.637821 Groveland Rd06302334006609-0650-02318.807395 Knollwood Dr07302324002909-0820-011,115.567710 Knollwood Dr06302334005209-1160-00709.227718 Knollwood Dr06302334005109-1170-00434.257430 Spring Lake Rd07302323002209-1660-00725.857564 Spring Lake Rd07302323004310-0720-001,057.157721 Greenwood Dr06302341001510-0830-00581.337951 Greenwood Dr06302341001510-1060-005,290.232096 Hillview Rd05302342004910-1580-03927.338021 Eastwood Rd06302314005211-0540-00943.368281 Red Oak Drive0630231200711-1270-02790.538364 Red Oak Dr06302312001211-1350-01789.598380 Red Oak Dr0630231201211-1453-01383.907954 Sunnyside Rd0630231201211-1453-01383.90				
8380 Pleasant View Dr         063023220085         08-2020-02         492.86           8387 Pleasant View Dr         063023220044         08-2050-03         615.26           8281 Spring Lake Rd         063023220001         08-2460-00         1,600.26           8493 Spring Lk Rd         063023220001         08-2830-01         348.05           2849 Bronson Dr         073023210045         09-0080-01         1,248.41           7670 Groveland Rd         063023340012         09-0510-03         474.63           7821 Groveland Rd         063023340066         09-0650-02         318.80           7395 Knollwood Dr         073023240029         09-0820-01         1,115.56           7710 Knollwood Dr         063023340052         09-1160-00         709.22           7718 Knollwood Dr         063023320022         09-1660-00         725.85           7564 Spring Lake Rd         073023230023         09-1790-01         1,572.88           8120 Edgewood Dr         063023440055         10-0830-00         581.33           7951 Greenwood Dr.         063023410014         10-1040-02         404.07           7961 Greenwood Dr.         063023410015         10-1060-00         5,290.23           2096 Hillview Rd         053023420049         10-1580-03         927.33				
8387 Pleasant View Dr06302322004408-2050-03615.268281 Spring Lake Rd06302323004708-2460-001,600.268493 Spring Lk Rd06302322000108-2830-01348.052849 Bronson Dr07302321004509-0080-011,248.417670 Groveland Rd07302321002909-0480-02653.017715 Groveland Rd06302334001209-0510-03474.637821 Groveland Rd06302334006609-0650-02318.807395 Knollwood Dr07302324002909-0820-011,115.567710 Knollwood Dr06302334005209-1160-00709.227718 Knollwood Dr06302334005109-1170-00434.257430 Spring Lake Rd07302322001809-1790-011,572.888120 Edgewood Dr05302323004310-0720-001,057.157721 Greenwood Dr06302341001410-1040-02404.077961 Greenwood Dr06302341001510-160-005,290.232096 Hillview Rd05302342004910-1580-03927.338021 Eastwood Rd06302314007311-050-00707.168231 Eastwood Rd06302314005211-0540-00943.368281 Red Oak Drive06302312001211-1350-01789.598380 Red Oak Dr0630231201711-1380-02361.398450 Red Oak Dr0630231201211-1453-01383.907954 Sunnyside Rd06302342002311-1650-00366.73				
8281 Spring Lake Rd06302323004708-2460-001,600.268493 Spring Lk Rd06302322000108-2830-01348.052849 Bronson Dr07302321004509-0080-011,248.417670 Groveland Rd07302321002909-0480-02653.017715 Groveland Rd06302334001209-0510-03474.637821 Groveland Rd06302334006609-0650-02318.807395 Knollwood Dr07302324002909-0820-011,115.567710 Knollwood Dr06302334005209-1160-00709.227718 Knollwood Dr06302334005109-1170-00434.257430 Spring Lake Rd07302322001809-1790-011,572.888120 Edgewood Dr05302323004310-0720-001,057.157721 Greenwood Dr06302341001510-0830-00581.337951 Greenwood Dr06302341001510-1060-005,290.232096 Hillview Rd05302342004910-1580-03927.338021 Eastwood Rd06302314007311-050-00707.168231 Eastwood Rd06302314005211-0540-00943.368281 Red Oak Drive06302312006711-1270-02790.538364 Red Oak Dr06302312001211-1350-01789.598380 Red Oak Dr0630231201711-1380-02361.398450 Red Oak Dr0630231201211-1453-01383.907954 Sunnyside Rd06302342002311-1650-00366.73				
8493 Spring Lk Rd06302322000108-2830-01348.052849 Bronson Dr07302321004509-0080-011,248.417670 Groveland Rd07302321002909-0480-02653.017715 Groveland Rd06302334001209-0510-03474.637821 Groveland Rd06302334006609-0650-02318.807395 Knollwood Dr07302324002909-0820-011,115.567710 Knollwood Dr06302334005209-1160-00709.227718 Knollwood Dr06302334005109-1170-00434.257430 Spring Lake Rd07302322001809-1790-011,572.888120 Edgewood Dr05302323004310-0720-001,057.157721 Greenwood Dr06302341001510-1060-005,290.232096 Hillview Rd05302342004910-1580-03927.338021 Eastwood Rd06302314001511-050-00775.178185 Eastwood Rd06302314005211-0540-00943.368281 Red Oak Drive0630231200711-1350-01789.598380 Red Oak Dr0630231201211-1453-01383.907954 Sunnyside Rd06302312012611-1453-01383.907954 Sunnyside Rd0630231202311-1650-00366.73				
2849 Bronson Dr07302321004509-0080-011,248.417670 Groveland Rd07302321002909-0480-02653.017715 Groveland Rd06302334001209-0510-03474.637821 Groveland Rd06302334006609-0650-02318.807395 Knollwood Dr07302324002909-0820-011,115.567710 Knollwood Dr06302334005209-1160-00709.227718 Knollwood Dr06302334005109-1170-00434.257430 Spring Lake Rd07302322001809-1790-011,572.888120 Edgewood Dr05302323004310-0720-001,057.157721 Greenwood Dr06302344005510-0830-00581.337951 Greenwood Dr06302344005510-1060-005,290.232096 Hillview Rd05302342004910-1580-03927.338021 Eastwood Rd06302314001511-0520-00707.168231 Eastwood Rd06302314005211-0540-00943.368281 Red Oak Drive0630231200711-1270-02790.538364 Red Oak Dr06302312001211-1453-01789.598380 Red Oak Dr0630231201211-1453-01383.907954 Sunnyside Rd06302312012611-1453-01383.907954 Sunnyside Rd06302342002311-1650-00366.73				
7670 Groveland Rd07302321002909-0480-02653.017715 Groveland Rd06302334001209-0510-03474.637821 Groveland Rd06302334006609-0650-02318.807395 Knollwood Dr07302324002909-0820-011,115.567710 Knollwood Dr06302334005209-1160-00709.227718 Knollwood Dr06302334005109-1170-00434.257430 Spring Lake Rd07302322001809-1790-011,572.888120 Edgewood Dr05302323004310-0720-001,057.157721 Greenwood Dr06302344005510-0830-00581.337951 Greenwood Dr06302341001410-1040-02404.077961 Greenwood Dr06302341001510-160-005,290.232096 Hillview Rd05302342004910-1580-03927.338021 Eastwood Rd06302314007311-0360-00975.178185 Eastwood Rd06302314001511-0520-00707.168231 Eastwood Rd06302312006711-1270-02790.538364 Red Oak Drive0630231200711-1350-01789.598380 Red Oak Dr0630231201711-1380-02361.398450 Red Oak Dr0630231201211-1453-01383.907954 Sunnyside Rd06302342002311-1650-00366.73				
7715 Groveland Rd06302334001209-0510-03474.637821 Groveland Rd06302334006609-0650-02318.807395 Knollwood Dr07302324002909-0820-011,115.567710 Knollwood Dr06302334005209-1160-00709.227718 Knollwood Dr06302334005109-1170-00434.257430 Spring Lake Rd07302322001809-1790-011,572.888120 Edgewood Dr05302323004310-0720-001,057.157721 Greenwood Dr06302344005510-0830-00581.337951 Greenwood Dr06302341001410-1040-02404.077961 Greenwood Dr06302341001510-1270-00873.912299 Hillview Rd05302342004910-1580-03927.338021 Eastwood Rd06302314001511-0520-00707.168231 Eastwood Rd06302314005211-0540-00943.368281 Red Oak Drive06302312006711-1270-02790.538364 Red Oak Dr06302312001211-1350-01789.598380 Red Oak Dr0630231201211-1453-01383.907954 Sunnyside Rd0630231202311-1650-00366.73				
7821 Groveland Rd06302334006609-0650-02318.807395 Knollwood Dr07302324002909-0820-011,115.567710 Knollwood Dr06302334005209-1160-00709.227718 Knollwood Dr06302334005109-1170-00434.257430 Spring Lake Rd07302323002209-1660-00725.857564 Spring Lake Rd07302322001809-1790-011,572.888120 Edgewood Dr05302323004310-0720-001,057.157721 Greenwood Dr06302344005510-0830-00581.337951 Greenwood Dr06302341001410-1040-02404.077961 Greenwood Dr06302341001510-1270-00873.912299 Hillview Rd05302342004910-1580-03927.338021 Eastwood Rd06302314001511-0520-00707.168231 Eastwood Rd06302312006711-1270-02790.538364 Red Oak Dr06302312001211-1350-01789.598380 Red Oak Dr0630231201211-1453-01383.907954 Sunnyside Rd06302342002311-1650-00366.73				
7395 Knollwood Dr07302324002909-0820-011,115.567710 Knollwood Dr06302334005209-1160-00709.227718 Knollwood Dr06302334005109-1170-00434.257430 Spring Lake Rd07302323002209-1660-00725.857564 Spring Lake Rd07302322001809-1790-011,572.888120 Edgewood Dr05302323004310-0720-001,057.157721 Greenwood Dr06302344005510-0830-00581.337951 Greenwood Dr06302341001410-1040-02404.077961 Greenwood Dr06302341001510-1060-005,290.232096 Hillview Rd05302342004910-1580-03927.338021 Eastwood Rd06302314001511-0520-00707.168231 Eastwood Rd06302312006711-1270-02790.538364 Red Oak Dr06302312001211-1350-01789.598380 Red Oak Dr0630231201711-1380-02361.398450 Red Oak Dr06302312012611-1453-01383.907954 Sunnyside Rd06302342002311-1650-00366.73				
7710 Knollwood Dr06302334005209-1160-00709.227718 Knollwood Dr06302334005109-1170-00434.257430 Spring Lake Rd07302323002209-1660-00725.857564 Spring Lake Rd07302322001809-1790-011,572.888120 Edgewood Dr05302323004310-0720-001,057.157721 Greenwood Dr06302344005510-0830-00581.337951 Greenwood Dr06302341001410-1040-02404.077961 Greenwood Dr06302341001510-1660-005,290.232096 Hillview Rd05302342004910-1580-03927.338021 Eastwood Rd06302314001511-0520-00707.168231 Eastwood Rd06302314005211-0540-00943.368281 Red Oak Drive06302312006711-1270-02790.538364 Red Oak Dr0630231201211-1350-01789.598380 Red Oak Dr0630231201211-1453-01383.907954 Sunnyside Rd06302342002311-1650-00366.73				
7718 Knollwood Dr06302334005109-1170-00434.257430 Spring Lake Rd07302323002209-1660-00725.857564 Spring Lake Rd07302322001809-1790-011,572.888120 Edgewood Dr05302323004310-0720-001,057.157721 Greenwood Dr06302344005510-0830-00581.337951 Greenwood Dr06302341001410-1040-02404.077961 Greenwood Dr06302341001510-1060-005,290.232096 Hillview Rd05302342004910-1580-03927.338021 Eastwood Rd06302341007311-0360-00975.178185 Eastwood Rd06302314001511-0520-00707.168231 Eastwood Rd06302312006711-1270-02790.538364 Red Oak Dr06302312001211-1350-01789.598380 Red Oak Dr0630231201711-1453-01383.907954 Sunnyside Rd06302342002311-1650-00366.73				,
7430 Spring Lake Rd07302323002209-1660-00725.857564 Spring Lake Rd07302322001809-1790-011,572.888120 Edgewood Dr05302323004310-0720-001,057.157721 Greenwood Dr06302344005510-0830-00581.337951 Greenwood Dr06302341001410-1040-02404.077961 Greenwood Dr06302341001510-1060-005,290.232096 Hillview Rd05302342004910-1580-03927.338021 Eastwood Rd06302314001511-0520-00707.168231 Eastwood Rd06302314005211-0540-00943.368281 Red Oak Drive06302312006711-1270-02790.538364 Red Oak Dr06302312010711-1380-02361.398450 Red Oak Dr0630231201211-1453-01383.907954 Sunnyside Rd06302342002311-1650-00366.73				
7564 Spring Lake Rd07302322001809-1790-011,572.888120 Edgewood Dr05302323004310-0720-001,057.157721 Greenwood Dr06302344005510-0830-00581.337951 Greenwood Dr06302341001410-1040-02404.077961 Greenwood Dr06302341001510-1060-005,290.232096 Hillview Rd05302342004910-1580-03927.338021 Eastwood Rd06302314001511-0520-00707.168231 Eastwood Rd06302314005211-0540-00943.368281 Red Oak Drive06302312006711-1270-02790.538364 Red Oak Dr06302312010711-1380-02361.398450 Red Oak Dr06302312012611-1453-01383.907954 Sunnyside Rd06302342002311-1650-00366.73				
8120 Edgewood Dr05302323004310-0720-001,057.157721 Greenwood Dr06302344005510-0830-00581.337951 Greenwood Dr06302341001410-1040-02404.077961 Greenwood Dr06302341001510-1060-005,290.232096 Hillview Rd05302344000610-1270-00873.912299 Hillview Rd05302342004910-1580-03927.338021 Eastwood Rd06302314001511-0360-00975.178185 Eastwood Rd06302314005211-0520-00707.168231 Eastwood Rd06302312006711-1270-02790.538364 Red Oak Drive0630231201211-1350-01789.598380 Red Oak Dr0630231201711-1453-01383.907954 Sunnyside Rd06302342002311-1650-00366.73				
7721 Greenwood Dr06302344005510-0830-00581.337951 Greenwood Dr.06302341001410-1040-02404.077961 Greenwood Dr06302341001510-1060-005,290.232096 Hillview Rd05302344000610-1270-00873.912299 Hillview Rd05302342004910-1580-03927.338021 Eastwood Rd06302314001511-0360-00975.178185 Eastwood Rd06302314005211-0540-00943.368281 Red Oak Drive06302312006711-1270-02790.538364 Red Oak Dr06302312010711-1380-02361.398450 Red Oak Dr06302312012611-1453-01383.907954 Sunnyside Rd06302342002311-1650-00366.73				
7951 Greenwood Dr.06302341001410-1040-02404.077961 Greenwood Dr06302341001510-1060-005,290.232096 Hillview Rd05302344000610-1270-00873.912299 Hillview Rd05302342004910-1580-03927.338021 Eastwood Rd06302341007311-0360-00975.178185 Eastwood Rd06302314001511-0520-00707.168231 Eastwood Rd06302312006711-1270-02790.538364 Red Oak Drive06302312001211-1350-01789.598380 Red Oak Dr06302312010711-1380-02361.398450 Red Oak Dr06302312012611-1453-01383.907954 Sunnyside Rd06302342002311-1650-00366.73				
2096 Hillview Rd05302344000610-1270-00873.912299 Hillview Rd05302342004910-1580-03927.338021 Eastwood Rd06302341007311-0360-00975.178185 Eastwood Rd06302314001511-0520-00707.168231 Eastwood Rd06302314005211-0540-00943.368281 Red Oak Drive06302312006711-1270-02790.538364 Red Oak Dr0630231201211-1350-01789.598380 Red Oak Dr0630231201711-1380-02361.398450 Red Oak Dr06302312012611-1453-01383.907954 Sunnyside Rd06302342002311-1650-00366.73	7951 Greenwood Dr.			
2096 Hillview Rd05302344000610-1270-00873.912299 Hillview Rd05302342004910-1580-03927.338021 Eastwood Rd06302341007311-0360-00975.178185 Eastwood Rd06302314001511-0520-00707.168231 Eastwood Rd06302314005211-0540-00943.368281 Red Oak Drive06302312006711-1270-02790.538364 Red Oak Dr06302312010711-1350-01789.598380 Red Oak Dr06302312010711-1453-01383.907954 Sunnyside Rd06302342002311-1650-00366.73	7961 Greenwood Dr	063023410015	10-1060-00	
8021 Eastwood Rd06302341007311-0360-00975.178185 Eastwood Rd06302314001511-0520-00707.168231 Eastwood Rd06302314005211-0540-00943.368281 Red Oak Drive06302312006711-1270-02790.538364 Red Oak Dr06302312001211-1350-01789.598380 Red Oak Dr06302312010711-1380-02361.398450 Red Oak Dr06302312012611-1453-01383.907954 Sunnyside Rd06302342002311-1650-00366.73	2096 Hillview Rd	053023440006	10-1270-00	873.91
8185 Eastwood Rd06302314001511-0520-00707.168231 Eastwood Rd06302314005211-0540-00943.368281 Red Oak Drive06302312006711-1270-02790.538364 Red Oak Dr06302312001211-1350-01789.598380 Red Oak Dr06302312010711-1380-02361.398450 Red Oak Dr06302312012611-1453-01383.907954 Sunnyside Rd06302342002311-1650-00366.73	2299 Hillview Rd	053023420049	10-1580-03	927.33
8231 Eastwood Rd06302314005211-0540-00943.368281 Red Oak Drive06302312006711-1270-02790.538364 Red Oak Dr06302312001211-1350-01789.598380 Red Oak Dr06302312010711-1380-02361.398450 Red Oak Dr06302312012611-1453-01383.907954 Sunnyside Rd06302342002311-1650-00366.73	8021 Eastwood Rd	063023410073	11-0360-00	975.17
8281 Red Oak Drive06302312006711-1270-02790.538364 Red Oak Dr06302312001211-1350-01789.598380 Red Oak Dr06302312010711-1380-02361.398450 Red Oak Dr06302312012611-1453-01383.907954 Sunnyside Rd06302342002311-1650-00366.73	8185 Eastwood Rd	063023140015	11-0520-00	707.16
8364 Red Oak Dr06302312001211-1350-01789.598380 Red Oak Dr06302312010711-1380-02361.398450 Red Oak Dr06302312012611-1453-01383.907954 Sunnyside Rd06302342002311-1650-00366.73	8231 Eastwood Rd	063023140052	11-0540-00	943.36
8380 Red Oak Dr06302312010711-1380-02361.398450 Red Oak Dr06302312012611-1453-01383.907954 Sunnyside Rd06302342002311-1650-00366.73				790.53
8450 Red Oak Dr06302312012611-1453-01383.907954 Sunnyside Rd06302342002311-1650-00366.73				
7954 Sunnyside Rd 063023420023 11-1650-00 366.73				
5061 Edgewood Dr         083023330082         12-0210-00         866.33	•			
	5061 Edgewood Dr	083023330082	12-0210-00	866.33

Certify To Taxes for 2024

Address 1	PIN	Account	Total
5189 Edgewood Dr	083023330003	12-0280-02	919.10
5250 Edgewood Dr	083023310011	12-0340-02	700.85
5280 Edgewood Dr	083023310008	12-0380-03	864.12
5209 Greenfield Ave	083023310017	12-0430-01	612.97
2701 Mounds View Blvd	063023430028	12-0740-01	295.78
2975 Mounds View Blvd	063023230045	12-0880-01	868.85
7780 Long Lake Rd	063023440067	12-1100-03	557.01
7990 Long Lake Rd	063023410009	12-1290-00	415.56
8041 Long Lake Rd	053023320007	12-1340-00	348.36
8046 Long Lake Rd	063023410006	12-1350-02	1,186.92
8101 Long Lake Rd	053023230056	12-1410-01	1,228.82
2900 Sherwood Place	063023240082	17-0100-01	1,464.14
2400 County Rd J	053023220009	17-0790-00	20,143.58
2400 County Rd J	053023220009	17-0800-00	703.47
8312 Red Oak Dr	063023120018	17-0900-01	1,798.96
8247 Long Lake Rd	053023230031	17-1280-00	715.42
2459 Sherwood Rd	053023230047	17-1880-00	922.04
2450 Sherwood Rd	053023320054	17-1890-02	840.84
2139 Pinewood Dr	053023440079	17-2760-02	980.75
5455 Adams St	083023120063	17-2850-00	483.90
2125 Belle Lane	083023110003	17-2910-01	2,064.12
2536 County Rd H2	083023320107	17-3780-01	778.63
5060 Eastwood Rd	073023440094	17-3920-01	984.45
5060 Rainbow Lane	073023440078	17-4120-00	2,047.82
5060 Sunnyside Rd	073023430095	17-4200-00	832.42
2653 Clearview Ave	073023420014	17-4330-00	2,354.64
3025 County Rd H	073023330036	17-4810-01	555.99
6970 Pleasant View Dr	073023330010	17-4840-02	583.61
7658 Silver Lake Rd	073023210076	17-5140-01	1,516.89
			134,632.43

THIS PAGE LEFT BLANK INTENTIONALLY



Item No: Meeting Date: Type of Business: City Administrator Review: 08D October 9, 2023 Council Business

City of Mounds View Staff Report

To: From: Item Title/Subject: Honorable Mayor and View City Council Phil Carlson, AICP, Stantec, Interim City Planner Resolution 9810, Approving Apple Tree Dental, PUD Amendment, Parking Lot Expansion

### Introduction:

Apple Tree Dental wants to expand the parking lot in the southwest part of their site at 2442 Mounds View Blvd, along the Long Lake Road frontage. They are applying for an amendment to the PUD to accomplish this addition.

### Discussion:

The Apple Tree Dental request for a PUD amendment for an expanded parking lot was heard by the Planning Commission at their October 4, 2023 meeting. The staff report to the Planning Commission is attached with pertinent project details.

### Staff Recommendation:

Staff recommends the City Council adopt Resolution 9810 approving Apple Tree Dental PUD amendment parking lot expansion by motion.

Respectfully submitted,

Phil Carlson, AICP Interim City Planner

Application	Submitted	Complete	Planning Commission	City Council	Deadline for City Action
PUD Amendment	Sept. 20, 2023	Sept. 20, 2023	Oct. 4, 2023	Oct. 9, 2023	Nov. 20, 2023

Attachment:

- 1) Planning Commission report of October 4, 2023
- 2) Application
- 3) Plans
- 4) Resolution
- 5) Publication Notice



COMMUNITY DEVELOPMENT DEPARTMENT

PLANNING APPLICATION

2401 **Mounds View Blvd.**, Mounds View, MN 55112 (763) 717-4020 \* Fax (763) 717-4019 permits@**moundsviewmn.org** 

Please Type or Print Information - Complete Both Sides of This Form

Applicant Information		
Name of Applicant		Work #
Address	City	State Zip
Home #	Cell #	Fax #
E-mail		
Interest in Property (check app	propriate box)	
Owner of Property	Contract for Deed Owner	Lessee, Operator, Manager
Agreement to Purchase	Other	

Applicants must provide evidence of interest in property at the time of application, and if you are not the owner of the property, you must either provide a letter of permission from the owner giving consent to the filing of this application or the property owner must sign this application for it to be accepted.

### **Property Description/Proposal**

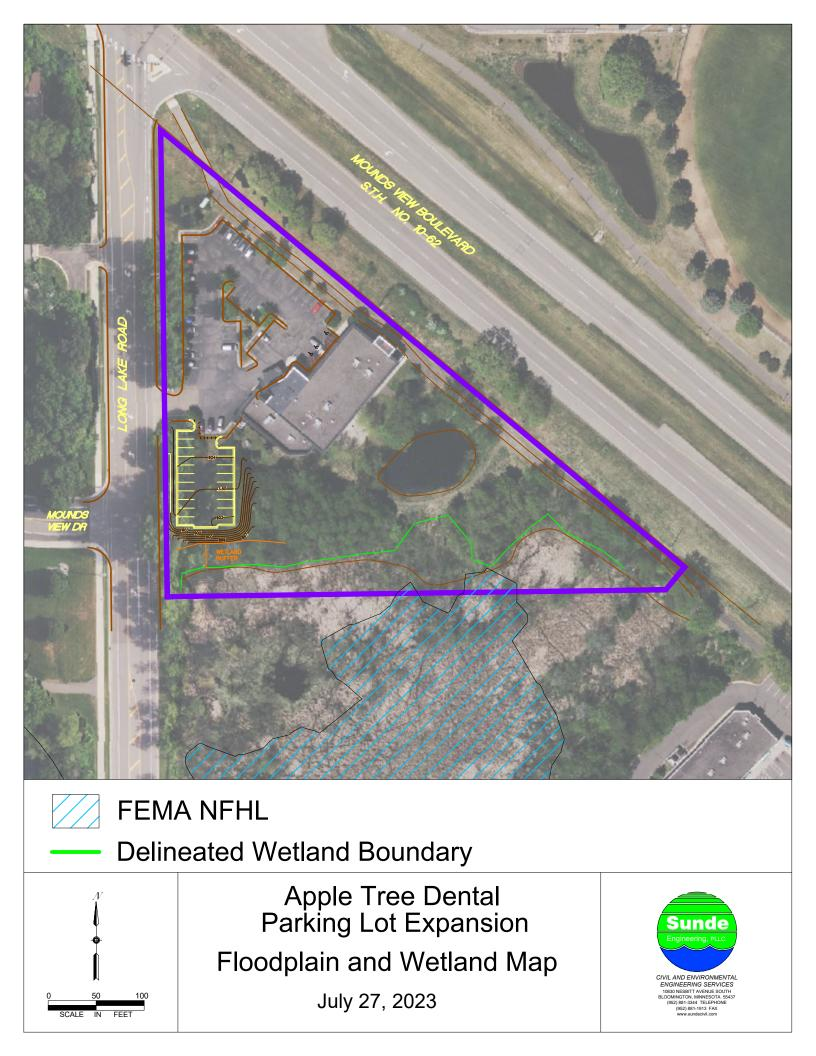
Address or General Location	
Legal Description	
Property Identification # (PIN #)	
# of Acres	Current Zoning

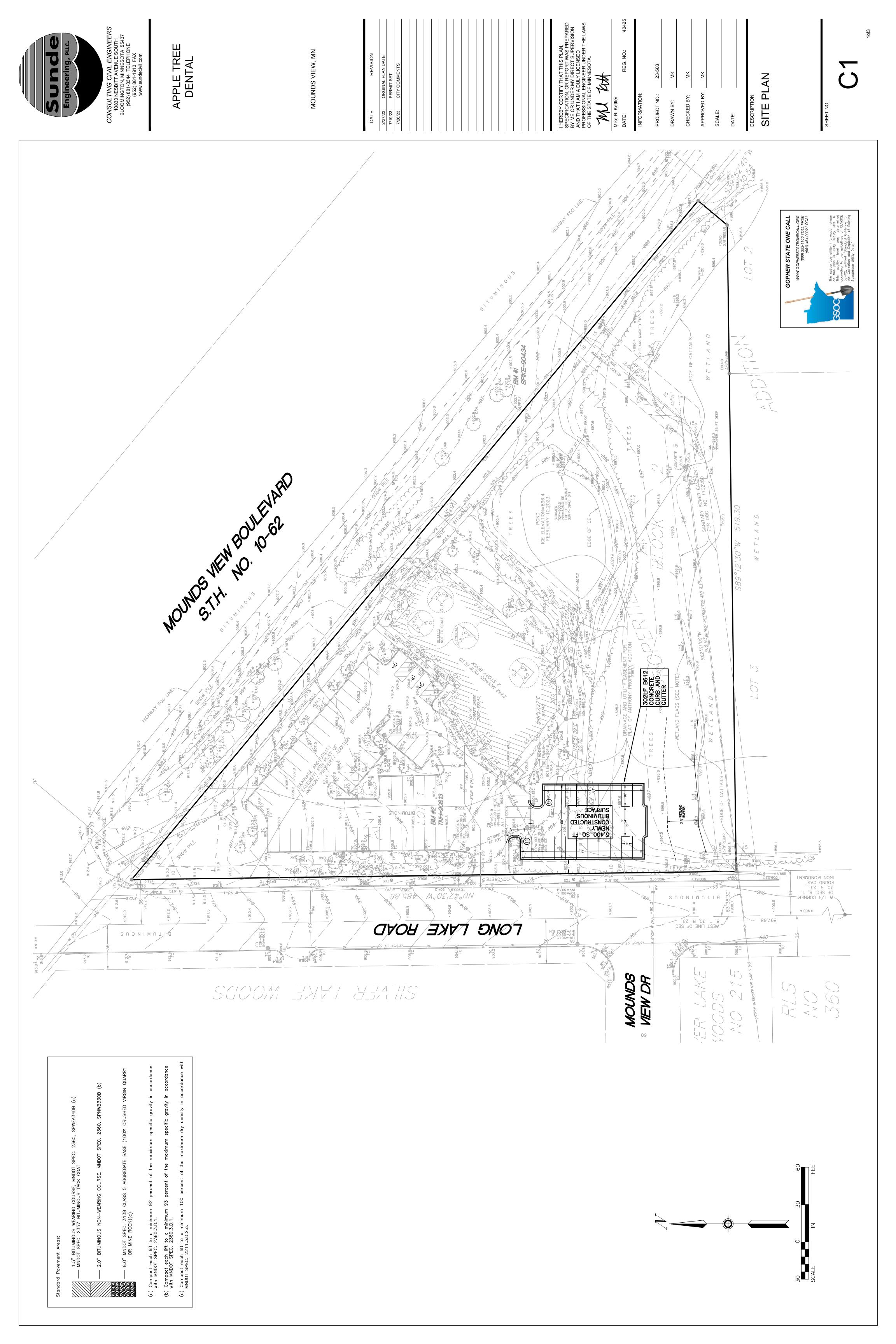
### Type of Application (Please check the appropriate boxes):

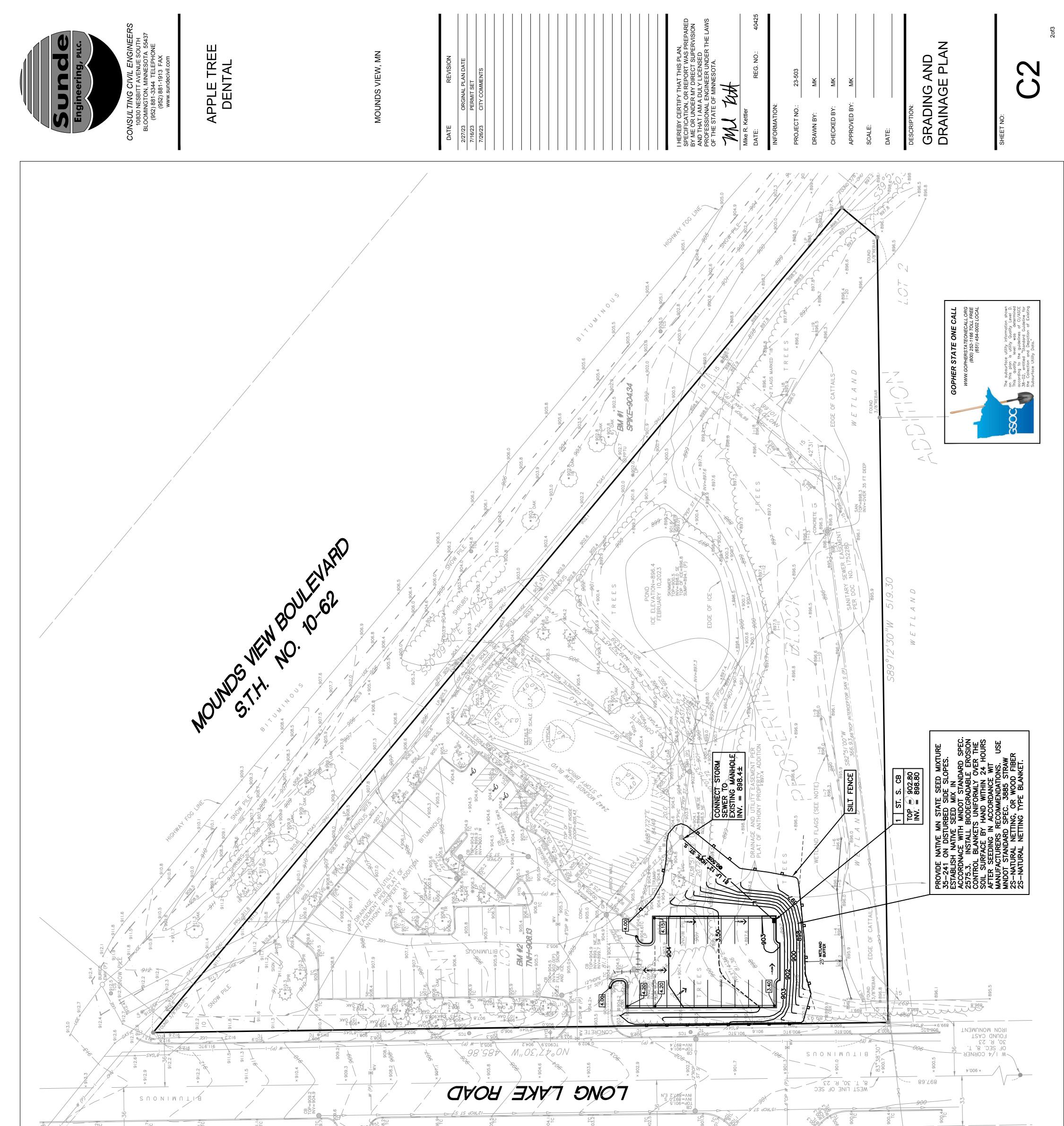
	1.
Comprehensive Plan Amendment	\$500
Rezoning	\$500
Major Subdivision	\$700
Minor Subdivision	\$350
Planned Unit Development (PUD)	\$750
PUD Amendment	\$400
Conditional Use Permit/Amendment	R-1, R-2 \$200; all others \$400
Interim Use Permit/Amendment	\$400
Variance	R-1, R-2 \$200; all others \$400
Administrative Variance	R-1, R-2 \$100
Text Amendment, Zoning Code	\$400
Text Amendment, Other City Code	\$300
Develop Review/Site Plan Review	\$400
Wetland Alteration Permit	R-1, R-2 \$200; all others \$350
Wetland Buffer Permit	R-1, R-2 \$30; all others \$100
Easement Vacation	\$250
Re-approval of Minor Subdivision or Plat	Minor Subd. \$50; Plat \$100
Zoning Review of B-1 District Proposed Use	\$200

# Application fees are non-refundable.

Present Use of Property Dental	clinic and administrativ	e offices
Property Classification	Abstract	Torrens
<b>Description of Proposal</b> (attach a Expansion of parking lot to prov		
· · · · · · · · · · · · · · · · · · ·		
		×
BEST OF MY KNOWLEDGE, TH	HE INFORMATION PROV	EREBY DECLARE THAT, TO THE /IDED IS TRUE AND ACCURATE. Applicants are responsible for all
costs in <i>excess</i> of the application. Such excess fee Mounds View. Excess fees r staff time, and fees for plann deposit may be required in a with this application. (If a de	cation fee incurred by t es are to be paid upon re may include, but shall n ing consultants, attorney advance to cover any ar posit is required, the ap	the City in the processing of this ceipt of statement from the City of ot be limited to, photocopy costs, vs and engineers. In some cases, a nticipated excess costs associated plicant shall remain responsible for ation fee and deposit amount.)
	and that I am responsib	formation listed in the Planning le for all costs incurred by the City
Name of Applicant (typed/printed) Signature of Applicant	Christopher J Wand	0
Name of Property Owner (typed/p	rinted) Dr. Michael Held	geson, Apple Tree Dental
Signature of Property Owner		CEO
Address of Owner 2442 Moun		View, MN 55112
Phone Number of Owner (763) 7		
E-mail of Owner <u>mhelgeson@a</u>	ppletreedental.org	
FOR OFFICE USE ONLY:		p.
Date of Submittal 60-day Limit Planning Case No(s)	120-day lim	nit:
Fees Paid:         Application:		heck/Credit # Receipt #



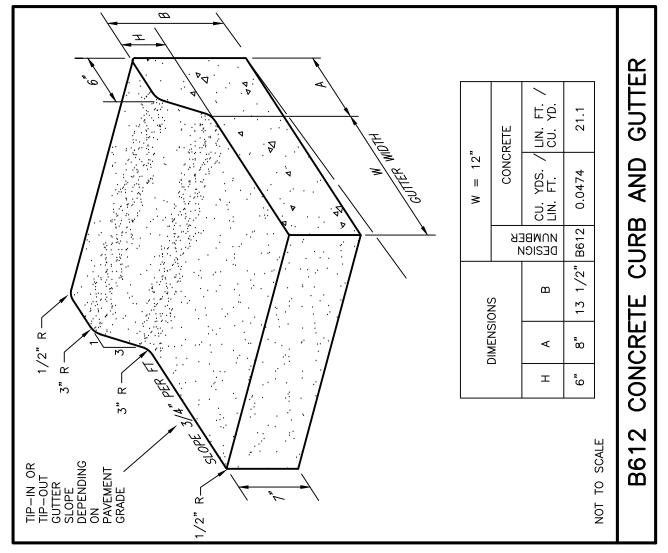




SGOOM BART DEKTIS	6606 1007 → 100 1007 → 1007 → 100 1007 → 1007 → 100 1007 → 1007 → 1007 → 1007 1007 →			
	SCOON	V/L/-7 V/-7/S //V// C_J/1//S		Object     Image: State of the
°s∎ <sup>2</sup>				
				60 FEET

Engineering, PLIC.	CONSULTING CIVIL ENGINEERS 10830 NESBITT AVENUE SOUTH 10830 NESBITT AVENUE SOUTH BLOOMINGTON, MINNESOTA 55437 (952) 881-3344 TELEPHONE (952) 881-1913 FAX www.sundecivil.com	APPLE TREE DENTAL	MOUNDS VIEW, MN	DATEREVISION2/27/23ORGINAL PLAN DATE7/19/23PERMIT SET7/26/23CITY COMMENTS	I HEREBY CERTIFY THAT THIS PLAN. SPECIFICATION, OR REPORT WAS PREPARED BY ME OR UNDER MY DIRECT SUPERVISION AND THAT I AM A DULY LICENSED THE STATE OF MINNESOTA. MIKE R. KENTER MIKE R.	SHEET NO:
<ul> <li>M A T E R I A L S :</li> <li>1. Storm Sewer Inlet Protection (areas with pedestrian or vehicle traffic): Emergency overflow is required. Take care to protect the catch basin curb-box from additional sediment escaping over the top of these devices while still allowing for emergency overflow.</li> <li>a. Road Drain Curb &amp; Gutter: With replaceable filter sock. Manufactured by WIMCO, 799 Theis Drive, Shakopee, MN 55379, Phone (952) 233-3055, (www.roaddrain.com).</li> <li>b. Silt Sack: Type B, regular flow (50 gpm/ft2), with curb deflector as required. Rectangular siltsack on round inlets. Manufactured by ACF ENVIRONMENTAL, 2831 Cardwell Road, Richmond, VA</li> </ul>	<ul> <li>23234. Phone (800) 448–3636. (www.acfenvironmental.cóm).</li> <li>c. <u>Dandy Sack</u>: With curb filter as required. Manufactured by DANDY PRODUCTS, 1095 Harcourt Road, Mount Vernon, OH 43050, Phone (800) 591–2284, (www.dandyproducts.com).</li> <li>d. <u>Dandy Bag</u>: With curb filter as required. Manufactured by DANDY PRODUCTS, 1095 Harcourt Road, Mount Vernon, OH 43050, Phone (800) 591–2284, (www.dandyproducts.com).</li> <li>e. <u>Sediguard Filter</u>: With Sediguard curbguard as required. Available from ERO-TEX, N94 W14330 Garwin Mace Drive, Menomonee Falls, WI 53051, Phone (866) 4377–6839, (www.ero-tex.net).</li> <li>2. <u>Topsoil</u>: Topsoil used for finish grading of areas to be turfed or planted shall meet the requirements of MNOT Standard Specification 3877 for topsoil borrow modified to contain no more than 35% sand. Topsoil shall be reasonably free of subscience of a cher objects over 51 mm (2 inches) in diameter; and without plants, roots, and other objects over 51 mm (2 inches) in diameter; and without plants, roots, and other objects over 51 mm (2 inches) in diameter; and without plants, roots, and other objects over 51 mm (2 inches) in diameter; and without plants, roots, and other objects over 51 mm (2 inches) in diameter; and without plants, roots, other objects over 51 mm (2 inches) in diameter; and without plants, roots, other objects over 51 mm (2 inches) in diameter; and without plants, roots, other objects over 51 mm (2 inches) in diameter; and without plants, roots, other objects over 51 mm (2 inches) in diameter; and without plants, roots, other objects over 51 mm (2 inches) in diameter; and without plants, roots, other objects over 51 mm (2 inches) in diameter; and without plants, roots, other objects over 51 mm (2 inches) in diameter; and without plants, roots, other objects over 51 mm (2 inches) in diameter; and without plants, roots, other objects over 51 mm (2 inches) in diameter; and without plants, roots, other objects over 51 mm (2 inches) in diameter; and without plants, roots, other obj</li></ul>		<ol> <li><u>Aggregate for Block and Rock Sediment Filter</u>: 25 mm (1 inch) to 50 mm (2 inch) diameter rock, MNDOT Standard Specification 3137 CA-1, CA-2, or CA-3 Coarse Aggregate, or equal.</li> <li><u>Block and Rock Inlet Filters</u>: Block and Rock Inlet Filters consist of open-core concrete masony blocks, wire screen with the catchbosin inlet. Place wire screen around the perimeter to the block barrier before the rock is placed. The screen acts to prevent the rocks from being washed through the blocks. Place rock against the wire mesh to the the othbosin inlet. Place wire screen around the perimeter to the blocks in order to form a barrier height of 16". CA-2, CA-3, or equal Coarse Aggregate. Install two courses of 8" blocks in order to form a barrier height of 16".</li> <li><u>Concrete Block for Block and Rock Inlet Filter</u>: Standard units with nominal face dimensions of 16 x 8 inches. Minimum 8 inches nominal depth.</li> <li><u>Concrete Block and Rock Inlet Filter</u>: 12 mm (0.5 inch) openings</li> <li><u>Tightly bound bales of unrotted hoy, straw, or other grass locally available from recent cuttings.</u></li> <li><u>Biodegradable Erosion Control Blankets</u>: In accordance with MNDOT Standard Specification 38B5.</li> <li><u>Erosion Control Motting</u>: Landlock TRM 450 Turf Reinforcement Mat manufactured by Propex, Inc. (www.goeotextile.com), or approved equal soil erosion control matting.</li> <li><u>Erosion Control Motting</u>: Landlock TRM 450 Turf Reinforcement Mat manufactured by Propex, Inc. (www.goeotextile.com), or approved equal soil erosion control matting.</li> </ol>		<ul> <li>11.11 S. J. C. LULON MOL MALLE MALLE MALLET.</li> <li>1.2. Important of the state and state of the matter of the matter</li></ul>	

<ul> <li>E R O S I O N P R E V E N TI O N P R A C TI C E S : <ol> <li>Delinecte the location of areas not to be disturbed (e.g. with flags, states, signs, silt fence, etc.) on the development site before work begins.</li> <li>Delinecte the location of trees and surface vegetation wherever possible. Schedule construction in order to expose the strongest provided and and turning waters as soon as possible. Schedule construction phosing, vegetative buffer strops, indicated and and turning waters as soon as possible, but in no case later than 14 contender days, on all disturbance or redisturbance o</li></ol></li></ul>	<ul> <li>(WPCA) device or standard.</li> <li>14. The contractor shall inspect on a weekly basis and after any rainfall greater than 0.5° all and make any repoirs immediately. An inspection log shall be kept on site detailing these preformed.</li> <li>5.T O R M D R A I N A G E : <ol> <li>Unless otherwise indicated, use reinforced, precast, concrete maintenance holes and catch scattors and more approximate and the static and precast bases. Joints for all precisions and water stop nubber operates and practations and careful variable distribution and articlegation and excitations and excitations and excitations and excitations and are adequal up to 300. The inside barrel diameter shall not be less than 48 inches.</li> <li>2. Install catchesin casting. The inside barrel diameter shall not be less than 48 inches.</li> <li>3. All joints and connections in the storm sever system shall be gastight or wateright. Us prints and connections in the storm sever system shall be gastight or wateright. Us proved resisting in accordance with Mins for the front rim.</li> <li>3. All joints and connections in the storm sever system shall be gastight or wateright. Us prints to make wateright connections to monholes catchbasis, and there store are adequaled to make wateright connections to monholes catchbasis. and other stores. Least not other done with the front rim.</li> <li>3. All joints and connections for monholes catchbasis. and other identified as bring points to monhole adoptors<sup>2</sup> or "large primited <u>any</u> for reparts or connections to monhole solutions of the done solution of a stating lines hound tested to a fourter primes on the store sever points or wateridation and stated and state as an advector of the dyndrastic for the functions of the state as a state of the dyndrastic for th</li></ol></li></ul>	<ul> <li>H D F E R E Q U I R E M T S : <ol> <li>Install dual-wall, smooth interior, corrugated high-density polyethylene (HDPE) pipe at locations indicated on the pion. High-density polyethylene (HDPE) storm severes must meet ASIM F714 (see Minnesota Rules, Chapter 4714 and Installation Standard 1).</li> <li>Dual-wall, smooth interior, corrugated high-density polyethylene (HDPE) pipe shall conform to the requirements of ASIM F716 (see Minnesota Rules, Chapter 4714 and Installation Standard 1).</li> <li>Dual-wall, smooth interior, corrugated high-density polyethylene (HDPE) pipe shall conform to the requirements of ASIM F2306 for pipe sizes 12-inch pipe sizes 4-inch to 10-inch diameter. Dual-wall, smooth interior, corrugated high-density polyethylene (HDPE) pipe shall conform to the requirements to 60-inch diameter.</li> <li>M Iftitings must comply with ASIM Standard D3212.</li> <li>All fittings must comply with ASIM Standard D3212.</li> <li>HDPE pipe connections into all connections including structures.</li> <li>HDPE pipe connections into all connections including structures.</li> <li>HDPE pipe on a continuous granular bed. Installation must comply with ASIM D2321. All sections of the corrugated HDPE pipe shall be coupled in order to provide water tight joints.</li> <li>Cy all HDPE pipe on a continuous granular bed. Installation must comply with ASIM D2321. All sections of the courget HDPE pipe shall be coupled in order to provide water tight joints.</li> </ol> </li> <li>Perform deflection tests on all HDPE pipe and le condict provide water tight joints.</li> <li>Perform deflection tests on all HDPE pipe shall be coupled in order to provide water tight joints.</li> <li>Perform deflection tests on all HDPE pipe shall be coupled in order to provide the test fight motion condicted in the sever lines have been installed on the condiction test sign with a SIM D2321. All sections of the points includes and leader biolit states on the sections of the courged biolit orotaret to provide water tight joints.</li> </ul>	Public Boart Public Boart Billion Bill
<ol> <li>I.T.E. G. R.A. D. I. N.G.:</li> <li>Visit the site. Become formilor with the site and existing site conditions including available soil reports. Examine all local conditions at the site, and assume responsibility as to the grades, contours, and the character of the existing grades. Rivewise the drawings and specifications covering this work and become formilior with the anticipated site conditions.</li> <li>Unless subwise prodes. The proposed grades have the drawings and specifications covering this work and become formilior with the anticipated site conditions.</li> <li>Unless subwise prodes. The proposed grades have the drawings and specifications covering this work and become formilior with the anticipated site conditions.</li> <li>Unless subwise provement and proposed grades at construction lines otherwise indicated.</li> <li>Unless are new work connects to existing work, field verify existing elevations and grades prior to beginning the new work. Match existing grades at construction limits were and and grades at proposed grades. The antimative submitted in the proposed provement areas: non-in m. (3.28 feet) below the finished subgrade in the proposed powerment areas.</li> <li>Remova de all in all utility trenches to grades at construction limits is required for every 100 feet of the cost.</li> <li>Comptot and the provement areas in accordance with MNOT Standard Sherifording and fills porced breaking benefit foolings, slobs, and powermist. A least on ecompaction lest is required for every 100 feet of the treak and and and and and and a standard for and and and and and and and and and a standard proceed in provement areas.</li> <li>Comptot all in proposed sides on the construction. Plocing on the finite density tests in bodding and anter antime and and and and and and and and and and</li></ol>	<ol> <li>Subjection is a preserved on the second frame that the final the fload the measured frame the subgrade the subgrade shall be considered unstable for bases over the subgrade the subtrance strong with material and recently and material and subgrade the subtrance strong with material and recently and recomparing or within got more than 50 mm (2) releasy. Inserved frame that the rut. Carete any solid protein and recently and the nut. Caret any solid protein and recently and the rut. Caret any solid protein and recently and the nut. Caret any solid protein and recently and the nut. Caret any solid protein and recently and the nut. Caret any solid protein and recently and the nut. Caret any solid protein the valuation of a subgrade within the building and powerent areas with the fload efforts. To and provide the first 5 the rarea where the proposed grade adjored mater and any uncontaminated fill material.</li> <li>In areas where the proposed grade adjacent to the curb line slopes upward or downward, grade the first 5 the grad provide inspection and approvel of all subgrades within the building and powerent areas with the descendence figures. Coordinate inspection and approvel of all subgrades within the building and powerent areas with the descendence figures. To and exceeding to solve and adjored the side to the finished elevations shown on the plan. Import an export and received the other and received to the control of the control of the control of the seconder and receiver and the receiver and receivereceiver and receiver and receivere and receivereceiver and rece</li></ol>		



TEMPORARY ROCK CONSTRUCTION ENTRANCE

24-INCH HIGH CUT-OFF DIN WITH MAXIMUM SIDESLOPES 4:1

# G E N E R A L:

÷

Existing boundary, location, topographic, and utility information shown on this plan is from a field survey by Sunde Surveying dated May 2023. The Engineer is not responsible for inaccuracies related to the survey information.

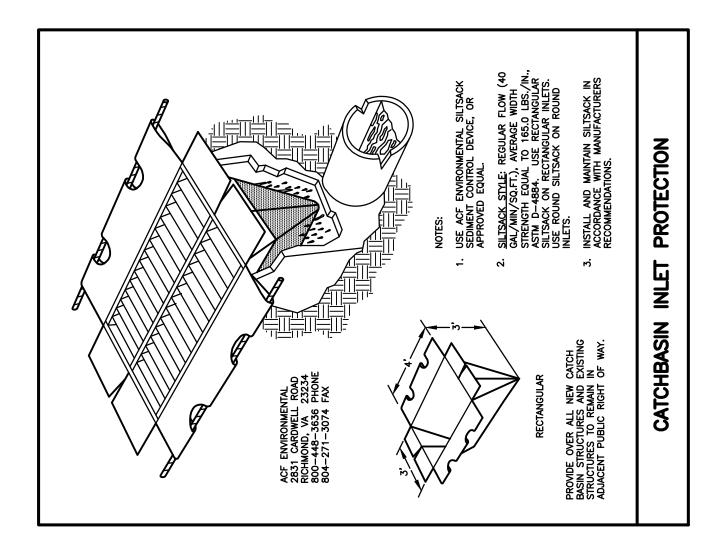
- Perform all construction activity in accordance with the Minnesota Pollution Control Agency GENERAL STORMWATER PERMIT FOR CONSTRUCTION ACTIVITY issued August 1, 2018 and all subsequent amendments thereto. ordance with State and Local requ Perform all construction work in acc ы. У
- Comply with all applicable local, state, and federal safety regulations. Comply with the work safety practices specified by the Occupational Safety and Health Administration (OSHA). OSHA prohibits entry into "confined spaces," such as manholes and inlets (see 29 CFR Section 1910.146), without undertaking certain specific practices and procedures. Bench or slope sidewalls in order to provide safe working conditions and stability for the placement of engineered fill. Perform excavations in accordance with the requirements of O.S.H.A. 29 CFR, Part 1926, Subpart P, Excavations. The Contractor i responsible for naming the "Competent Individual" in accordance with CFR 1926.6. Sloping or benching for excavations greater than 20 feet deep must be approved by a registered professional engineer (www.osha.gov). Safety is solely the responsibility of the Contractor, who is also solely responsible for the construction means, methods, techniques, sequences or procedures, and for safety precautions and programs in connection with the Work. 4.
  - <u>ю</u>

- The Engineer shall not have control over, charge of, or responsibility for the construction means, methods, techniques, sequences or procedures, or for safety precautions and programs in connection with the Work. The Engineer's review shall not constitute approval of safety precautions or of any construction means, methods, techniques, sequences, or procedures <u>.</u>
- Examine all local conditions at the site, and assume responsibility as to the grades, contours, and the character of the earth, existing conditions, and other items that may be encountered during excavation work above or below the existing grades. Review the drawings, specifications, and geotechnical report covering this work and become familiar with the anticipated site conditions. Ч.
  - The Contractor is solely responsible for all utility locates. Contact utility companies for locations of all public and private utilities within the work area prior to beginning construction. Contact GOPHER STATE ONE CALL at (651) 454–0002 in the Minneapolis/St. Paul metro area, or 1–800–252–1166 elsewhere in Minnesota for exact locations of existing utilities al least 48 working hours (not including weekends and holidays) before beginning any construction in accordance with Minnesota Statute 216D. Obtain ticket number and meet with representatives of the various utilities at the eiket number information. Gopher State One Call is a free service that locates municipal and utility company lines, but does not locate private utility lines. Use an independent locator service or other means in order to obtain locations of private utility lines including, but not limited to, underground electric cables, telephone, TV, and lawn ω̈́

- A licensed surveyor shall perform construction staking. The Contractor shall provide and be responsible for the staking. Verify all plan and detail dimensions prior to construction staking. Stake the limits of walkways and curbing prior to valvebox, maintenance hole, and catchbasin installation. Adjust valvebox and maintenance hole locations in order to avo conflicts with curb and gutter. Adjust catchbasin locations in order to align properly with curb and gutter. <u>о</u>
  - ain, and ms to ren ons in order to preserve existing ite Provide temporary fences, barricades, coverings, and other protect to prevent injury or damage to person or property. 10.
- Pothole to verify the positions of existing underground facilities at a sufficient number of locations in order to assure that no conflict with the proposed work exists and that sufficient clearance is available. 1.
- Where existing gas, electric, cable, or telephone utilities conflict with the Work, coordinate the abandonment, relocation, offset, or support of the existing utilities with the appropriate local utility companies. Coordinate new gas meter and gas line installation, electric meter and electric service installation, cable service, and telephone service installation with the local utility companies. 12.

- Arrange for and secure suitable disposal areas off-site. Dispose of all excess soil, waste material, debris, and all materials not designated for salvage. Waste material and debris includes trees, stumps, pipe, concrete, asphaltic concrete, cans, or other waste material from the construction operations. Obtain the rights to any waste area for disposal of unsuitable or surplus material either shown or not shown on the plans. All work in disposing of such material shall be considered incidental to the work. All disposal must conform to applicable solid waste disposal permit regulations. Obtain the considered incidental to the work. All disposal must conform to applicable solid waste disposal permit regulations. Obtain and the considered incidental to the work. 13.
  - Straight line saw-cut existing bituminous or concrete surfacing at the perimeter of pavement removal areas. Use saws that provide water to the blade. Do not allow the slurry produced by this process to be tracked outside of the immediate work area or discharged into the sewer system. Tack and match all connections to existing bituminous pavement. 4.
    - All materials required for this work shall be new material conforming to the requirements for class, kind, grade, size, quality, and other details specified herein or as shown on the Plans. Do not use recycled or salvaged aggregate, asphaltic pavement, crushed concrete, or scrap shingles. Unless otherwise indicated, the Contractor shall furnish all required materials. 15.
- Document existing conditions (photographs, video, field survey, etc.) in order to enable restoration to match existing conditions and in order to ensure that restored areas have positive drainage similar to existing conditions. 16.

- age by surface water runoff. ect sub grades from dar Pro 17. 18.
- rs, and similar items to Full design strength is not available in bituminous pavement areas until the final lift of asphalt is compacted into pl Protect pavement areas from overloading by delivery trucks, construction equipment, and other vehicles. Adiust all curb stops, valve boxes, maintenance hole castings, catchbasin cretings, cleanout covers, and similar items nce hole castings, catchbasin castings, cl
  - 20. Compact 3" of Class 5 Aggregate Base into place below all proposed curb and gutter. 19. Adjust all curb stops, valve boxes, mai finished grade.
- These plans, prepared by Sunde Engineering, PLLC., do not extend to or include systems pertaining to the safety of the construction contractor or its employees, agents, or representatives in the performance of the work. The seal of Sunde Engineering's registered professional engineer hereon does not extend to any such safety systems that may nor or hereafter be incorporated into these plans. The construction contractor shall prepare or obtain the appropriate safety systems which may be required by U.S. Occupational Safety and Health Administration (OSHA) and/or local regulations. 21.
  - 22.
- <u>Bituminous Pavement Tolerances</u>: Check bituminous pavement surfaces with a 10-foot (3-meter) straightedge. Remove and replace any part of the bituminous pavement where the deviation of surface flatness in excess of 1/4 inch (6 mm). After compaction, the thickness of each bituminous course shall be within plus or minus 1/2 inch (13 mm) of the thickness shown on the Plans. Remove and replace any part of the bituminous pavement that is constructed with less than the minimum required thickness.
  - 23. <u>Pavement Alignment Tolerances</u> : Lateral deviation from established alignment of the pavement edge shall not exceed plus or minus 0.10 foot (30 mm). Vertical deviation from established grade of the pavement shall not exceed plus or minus 0.04 foot (13 mm) at any point.
    - Grading for all sidewalks and accessible routes, including driveway crossings, shall conform to current State and Federal Americans with Disabilities Act (ADA) requirements. In accordance with ADA Section 403.3, slopes shall not exceed exceed 2% cross slope or 5% in the direction of travel. Sidewalk access to external building doors shall be ADA compliant. Accessible parking stalls shall not exceed 2% slope in any direction. 24.
      - 25. Curb ramps on accessible routes shall comply with sections 405 and 406 of the Americans with Disabilities Act Accessibility Guidelines (ADAAG).
- 26. Accessible parking spaces shall be provided in accordance with winnexed with ADA Section 703.7.2.1 27. Accessible parking spaces shall include the International Symbol of Accessibility complying with ADA Section 703.7.2.1 painted in the center of the parking space, 4-ft. high. Hatch handicapped access aisles with white 4-inch wide painted stripes 18-inches on center and at 45 degree angles to the stalls.





Item No: 07C Meeting Date: October 4, 2023 Type of Business: Planning Business Planning Case: N/A

City of Mounds View Staff Report

To: From: Item Title/Subject:

Address: PID: Zoning: Owner: Applicant: Request: Mounds View Planning Commission Phil Carlson, AICP, Stantec, Interim City Planner Apple Tree Dental, PUD Amendment, Parking Lot Expansion

2442 Mounds View Blvd. 083023230007 PUD Apple Tree Dental Mike Kettler, Sunde Engineering, on behalf of Apple Tree Dental PUD Amendment, Parking Lot Expansion

### Introduction:

Apple Tree Dental wants to expand the parking lot in the southwest part of their site at 2442 Mounds View Blvd, along the Long Lake Road frontage. They are applying for an amendment to the PUD to accomplish this addition.

### **Background:**

The Apple Tree Dental building is part of a planned unit development (PUD) approved in 1998 which has been amended several times since. The PUD includes a mix of uses on several lots, including the AMC theaters, the Subway sandwich shop, and the Bridges school program (but not Moe's American Grill). The lot at 2442 Mounds View Blvd. was originally approved for a restaurant but the PUD was amended in 2003 to allow office use, and in 2012 to allow a reduced setback to Mounds View Blvd (20 ft vs. 30 ft).

The building is noted in the 2003 approval as 15,000 sq ft, two stories. Required parking per Mounds View ordinance for a dental office is 1 space per 100 sq ft of net floor area, which



translates to 150 parking spaces required. The general office standard is 1 space per 175 sq ft, or 86 spaces required. There are currently 54 parking spaces in the lot in front of the building.

The proposed parking lot addition would remove 3 spaces at the south end for the drive aisle connection to the new 20-space parking lot, for a total of 71 spaces on site after the addition. The building is clearly short of parking according to city standards, so the addition is needed.

### **Discussion:**

### Parking

The Apple Tree Dental building is short of parking – the applicants note that the parking lot is typically full most of the time during business hours. Some staff park on Mounds View Drive; a crosswalk across Long Lake Road is being considered. The lot is full even with some vacant second floor space. The dental clinic is expanding into that second floor space, so the need for patient and visitor parking will increase.

It is in the city's interest to have commercial properties succeed and parking is an essential part of a successful office development – it prevents spillover onto other properties and prevent pedestrian safety issues. This parcel sat vacant as a restaurant site for many years after approval of the original PUD, which was amended to allow an office building instead. It is reasonable and appropriate to amend the PUD again to allow needed parking on site.

### Wetland/Woodland

The original PUD noted the wetland and mature oak woodland on site and sought to preserve the trees as much as possible. The location of the proposed parking lot is currently wooded with volunteer vegetation at the north edge of the wetland. There is a delineated wetland boundary that encroaches 25-30 ft into the south side of the site. The new parking lot would maintain a 25-ft buffer to the edge of the delineated wetland.

Some trees would be removed with the construction of the new parking lot, but there would be many more replaced – see *Landscaping* section below.

### Setback

The required front setback to Long Lake Road is 30 ft. Within a PUD, the zoning standards can be modified within an integrated plan. The proposed parking lot maintains a 21-ft setback to Long Lake Road, 1 ft more than approved on the north side of the property. The boulevard will be replanted with a generous and varied landscape plan.

### Landscaping

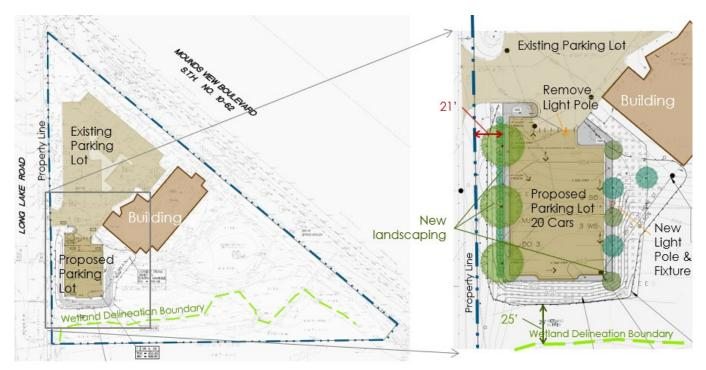
The parking lot would remove trees and other vegetation but would be landscaped on all sides with new overstory and understory trees, plus juniper shrubs along Long Lake Road that would grow to 5-6 ft high at maturity, adequate to screen headlights.

The Zoning Code has standards for removal and replacement of trees in Section 160.418. The applicant will need to provide details on the number, size, and type of trees to be removed and compare to the trees being proposed on the landscape plan.

### Lighting

There is an existing light pole on the south side of the existing parking lot, which is the north edge of the proposed parking lot. That pole and fixture would be removed and replaced on the east side of the new parking lot. The light will be farther from Long Lake Road than the existing pole and fixture.

The proposed plan is illustrated on the next page.



### Process:

The process for amending a PUD is governed by Section 160.302 which refers to amendment procedures in the code in Section 160.450-452. The process requires a recommendation from the Planning Commission and a public hearing in front of the City Council. Among the considerations:

*Adverse effects.* The Planning and Zoning Commission shall consider possible adverse effects of the proposed amendment or conditional use. Its judgment shall be based upon (but not limited to) the following factors:

- (1) Relationship to Municipal Comprehensive Plan;
- (2) The geographical area involved;
- (3) Whether the use will tend to or actually depreciate the area in which it is proposed;
- (4) The character of the surrounding area; and
- (5) The demonstrated need for the use

The proposed parking lot satisfactorily meets the five criteria above.

### 60-Day Deadline

The application was received on September 20, 2023. The deadline for final action by the City Council per State statute 15.99 is November 20, 2023.

### **Recommendation:**

City staff recommends that the City of Mounds View Planning Commission recommend approval of the PUD amendment for Apple Tree Dental to expand the parking lot at the south side of their property at 2442 Mounds View Blvd. as depicted on the Site Plan and Grading & Drainage Plan, both prepared by Sunde Engineering dated 9/16/2023, and the Landscape Plan prepared by INSITES dated 9-16-2023, with the following conditions:

### Conditions for Approval

- The applicant will provide details on the number, type, and size of trees to be removed for the parking lot project and compare this to the standards in Section 160.418, to be reviewed and approved by the City Planner and City Engineer prior to a building permit being issued.
- 2) The plans will be reviewed and approved by the City Engineer for stormwater, infrastructure, and other issues before a building permit is issued.
- 3) The lighting proposed to be relocated in the new parking lot will be a downcast cutoff type fixture with light levels that do not exceed 1 foot candle at the property line.

### Findings of Fact for Approval

- 1) Apple Tree Dental occupies the property at 2442 Mounds View Blvd, which is part of a planned unit development (PUD) approved in 1998. Modifications to the approved plans required an amendment to the PUD.
- 2) The building has experienced a shortage of parking, requiring parking across the street and crowded conditions. The building will expand the dental clinic use into second floor space that is now vacant, making the parking problems worse.
- 3) There are 54 parking spaces in the existing parking lot on the site. The applicants propose to construct a new 20-car parking lot in the southwest corner of the property, removing of 3 parking spaces, resulting in a total of 71 parking spaces for the property.
- 4) The proposed parking lot meets the criteria for approving an amendment to the PUD in Section 160.450-452 of the Zoning Code.

### Denial

If the Planning Commission wishes to deny the request they need to prepare findings that would articulate the reasons for denial.

Following comments from the public hearing, staff requests the Planning Commission recommend the City Council to approve Resolution 9810, by a motion.

Respectfully submitted,

Phil Carlson, AICP Interim City Planner

Attachment(s):

- 1) Application
- 2) Plans
- 3) Resolution

### **RESOLUTION 1165-23**

### CITY OF MOUNDS VIEW COUNTY OF RAMSEY STATE OF MINNESOTA

### RESOLUTION RECOMMENDING APPROVAL OF AN AMENDMENT TO THE O'NEIL PROPERTY PLANNED UNIT DEVELOPMENT FOR A 20-CAR PARKING LOT AT 2442 MOUNDS VIEW BLVD;

**WHEREAS**, the Mounds View City Council approved the 26-acre O' Neil Property Planned Unit Development (PUD) in May 1998 for the development of a movie theater, retail, restaurant, office and parking uses; and,

**WHEREAS**, the parcel within the PUD now occupied by Apple Tree Dental located at 2442 Mounds View Blvd. is legally described as:

Lot 1, Block 2, Anthony Properties Addition PIN 08- 30- 23-23- 0007; and,

**WHEREAS**, the applicant and property owner wish to amend the PUD by adding a 20-car parking lot in the southwest part of the property; and,

**WHEREAS**, the Mounds View Planning Commission has reviewed this request and has examined the potential adverse effects that could result from such an amendment.

**NOW, THEREFORE, BE IT RESOLVED** that the Mounds View Planning Commission makes the following finding of fact related to this request:

- 1. Apple Tree Dental occupies the property at 2442 Mounds View Blvd, which is part of a planned unit development (PUD) approved in 1998. Modifications to the approved plans required an amendment to the PUD.
- 2. The building has experienced a shortage of parking, requiring parking across the street and crowded conditions. The building will expand the dental clinic use into second floor space that is now vacant, making the parking problems worse.
- 3. There are 54 parking spaces in the existing parking lot on the site. The applicants propose to construct a new 20-car parking lot in the southwest corner of the property, removing of 3 parking spaces, resulting in a total of 71 parking spaces for the property.
- 4. The proposed parking lot meets the criteria for approving an amendment to the PUD in Section 160.450-452 of the Zoning Code.

**NOW, THEREFORE, BE IT FURTHER RESOLVED** that the Mounds View Planning Commission, based upon the above findings of fact, does hereby recommend that the City Council approve an

amendment to the O' Neil Property Planned Unit Development (PUD) Agreement for a 20-car parking lot in the southwest corner of the property as described in the above noted planning case files.

Adopted this 4th day of October, 2023.

ATTEST:

(SEAL)

Gary Rundle, Planning Commission Chair

Brian Beeman, Assistant City Administrator

### **RESOLUTION 9810**

### CITY OF MOUNDS VIEW COUNTY OF RAMSEY STATE OF MINNESOTA

### RESOLUTION APPROVING AN AMENDMENT TO THE O'NEIL PROPERTY PLANNED UNIT DEVELOPMENT FOR A 20-CAR PARKING LOT AT 2442 MOUNDS VIEW BLVD; MOUNDS VIEW PLANNING CASE PA2023-0001

**WHEREAS**, the Mounds View City Council approved the 26-acre O' Neil Property Planned Unit Development (PUD) in May 1998 for the development of a movie theater, retail, restaurant, office and parking uses; and,

**WHEREAS**, the parcel within the PUD now occupied by Apple Tree Dental located at 2442 Mounds View Blvd. is legally described as:

Lot 1, Block 2, Anthony Properties Addition PIN 08- 30- 23-23- 0007; and,

**WHEREAS**, the applicant and property owner wish to amend the PUD by adding a 20-car parking lot in the southwest part of the property; and,

**WHEREAS**, the City Council has reviewed this request and has examined the potential adverse effects that could result from such an amendment.

**NOW, THEREFORE, BE IT RESOLVED** that the Mounds View City Council makes the following finding of fact related to this request:

- 1. Apple Tree Dental occupies the property at 2442 Mounds View Blvd, which is part of a planned unit development (PUD) approved in 1998. Modifications to the approved plans required an amendment to the PUD.
- 2. The building has experienced a shortage of parking, requiring parking across the street and crowded conditions. The building will expand the dental clinic use into second floor space that is now vacant, making the parking problems worse.
- 3. There are 54 parking spaces in the existing parking lot on the site. The applicants propose to construct a new 20-car parking lot in the southwest corner of the property, removing of 3 parking spaces, resulting in a total of 71 parking spaces for the property.
- 4. The proposed parking lot meets the criteria for approving an amendment to the PUD in Section 160.450-452 of the Zoning Code.

**NOW, THEREFORE, BE IT FINALLY RESOLVED** that the Mounds View City Council, based upon the above findings of fact, does hereby approve an amendment to the O' Neil Property Planned Unit Development (PUD) Agreement for a 20-car parking lot in the southwest corner of the property as described in the above noted planning case files.

Adopted this 9th day of October, 2023.

Gary Meehlhause, Acting Mayor

ATTEST:

Nyle Zikmund, City Administrator

(SEAL)

### CITY OF MOUNDS VIEW RAMSEY COUNTY, MINNESOTA REVISED

**NOTICE IS HEREBY GIVEN** that the Mounds View City Council will hold a public hearing on Monday, October 9, 2023 at 6:30 p.m. at the Mounds View City Hall, 2401 Mounds View Boulevard, Mounds View, Minnesota, 55112 to consider a request from Apple Tree Dental for approval of an amendment to the O'Neill Property Planned Unit Development to construct an additional parking lot on the property. The subject property is located at 2442 Mounds View Blvd. The property is legally known as:

Lot 1, Block 2, Anthony Properties Addition PIN 083023230007

Anyone wanting to speak about this matter may be heard at this meeting. If you are unable to attend the meeting, contact City Administrator Nyle Zikmund. City staff will forward any comments to the City Council. Information regarding the request is available for review at City Hall. If you have any questions about the meeting or if you want to make an appointment to review the application, please contact Nyle Zikmund, City Administrator.

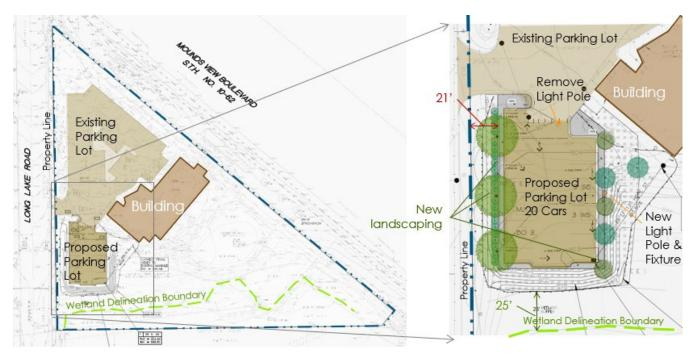
Phone: (763) 717-4001

Email: nyle.zikmund@moundsviewmn.org

Mail: 2401 Mounds View Blvd., Mounds View, MN 55112 The City is mailing this notice to all property owners within 500 feet of the subject property. Published one time in the St. Paul Pioneer Press Sept. 21, 2023.

The location of the property and the request are illustrated generally to the right above and below.







### STATE OF MINNESOTA)

COUNTY OF RAMSEY) ss.

CITY OF MOUNDS VIEW)

AFFIDAVIT OF MAILING NOTICE FOR PUBLIC HEARING

I, the undersigned, being the responsible party for this mailing, certify that on Thursday, September 21, 2023, on behalf of said City, deposited in the United States Mail copies of the attached notice of a public hearing. It is regarding a request for approval of an amendment to the O'Neill Property Planned Unit Development to construct an additional parking lot on the property. The subject property is located at 2442 Mounds View Blvd. The notices were mailed in a sealed envelope with postage thereon fully prepaid and addressed to the following persons:

(See attached list)

There is delivery service by the U.S. Mail between the place of the mailing and the places so addressed.

IN WITNESS WHEREOF I have hereunto subscribed my name this 21st day of September.

Jen Nelson, Permit Technician

State of Minnesota County of Ramsey

Subscribed and affirmed before be this  $21^{5^{\dagger}}$  day of <u>September</u>, 2023, by Jen Nelson, personally known to me, who acknowledged that she personally signed this document.

(SEAL/STAMP)



Karian Sholkes Notary Public

My Commission Expires: January 31, 2027

PWS HOLDINGS 19 LLC RISE LLC DBA TOMMY'S EXPRESS CAR WASH 4609 33RD AVE S STE 400 FARGO ND 58104-1001

JEAN L HANSON 2550 MOUNDSVIEW DR MOUNDS VIEW MN 55112-4110

ANUBIS REALTY LLC 24 LEAF WING DR NORTH OAKS MN 55127-6162 CITY OF MOUNDS VIEW 2401 MOUNDS VIEW BLVD MOUNDS VIEW MN 55112-1429

CITY OF MOUNDS VIEW 2401 MOUNDS VIEW BLVD MOUNDS VIEW MN 55112-1429 H2 FLATS LLC 6909 WINNETKA AVE N MINNEAPOLIS MN 55428-1777

ROBERTA J SCHILL 2552 MOUNDSVIEW DR # 50 MOUNDS VIEW MN 55112-4110

RICHARD SCHAAF 2556 MOUNDSVIEW DR UNIT 52 MOUNDS VIEW MN 55112-4110

APPLE TREE DENTAL 8960 SPRINGBROOK DR STE 150 MINNEAPOLIS MN 55435-5809

STEVEN A MIKKELSEN TR 2558 MOUNDSVIEW DR UNIT 53 MOUNDS VIEW MN 55112-4110

MARIAN R LARSON 2554 MOUNDSVIEW DR # 51 MOUNDS VIEW MN 55112-4110

KENTUCKY AVENUE HOLDINGS LLC 400 S 4TH ST STE 410 MINNEAPOLIS MN 55415-1419

MOUNDS VIEW RESIDENCE INC 2559 MOUNDSVIEW DR MOUNDS VIEW MN 55112-4146

### CITY OF MOUNDS VIEW RAMSEY COUNTY, MINNESOTA PUBLIC HEARING NOTICE

**NOTICE IS HEREBY GIVEN** that the Mounds View City Council will hold a public hearing on Monday, Oct. 9, 2023 at 6:30 p.m. at the Mounds View City Hall, 2401 Mounds View Boulevard, Mounds View, Minnesota, 55112 to consider a request from Apple Tree Dental for approval of an amendment to the O'Neill Property Planned Unit Development to construct an additional parking lot on the property. The subject property is located at 2442 Mounds View Blvd. The property is legally known as:

Lot 1, Block 2, Anthony Properties Addition PIN 083023230007

Anyone wanting to speak about this matter may be heard at this meeting. If you are unable to attend the meeting, contact City Administrator Nyle Zikmund. City staff will forward any comments to the City Council. Information regarding the request is available for review at City Hall. If you have any questions about this meeting or if you want to make an appointment to review the application, please contact Nyle Zikmund, City Administrator. Phone: (763) 717-4001 Email: nyle.zikmund@moundsviewmn.org Mail: 2401 Mounds View Blvd., Mounds View, MN 55112 The City is mailing this notice to all property owners within 500 feet of the subject property. Published one time in the St. Paul Pioneer Press on Sept. 21, 2023.

THIS PAGE LEFT BLANK INTENTIONALLY



Item No: 8.E Meeting Date: October 9, 2023 Type of Business: Council Business Administrator Review:

City of Mounds View Staff Report

To: From: Item Title/Subject: Honorable Mayor and City Council Gayle Bauman, Finance Director **Public Hearing** to Receive Public Input and Pass Upon Resolution 9812 Adopting a Special Assessment Levy for Unpaid Diseased Tree Charges.

A public hearing is scheduled for 6:00 P.M. or as soon thereafter to receive public input regarding the proposed assessment of unpaid administrative offense charges, nuisance abatement charges, and diseased tree charges. Individual notices of the meeting were sent by first class mail to the affected property owners.

The property owner may pay the amount due by 4:30 P.M. on Monday, October 9, 2023 in order to avoid the \$35.00 administrative fee. The owner may prepay the assessment between October 10, 2023 and November 9, 2023 without paying additional interest. After that, interest at the rate of 5.50% will accrue from October 9, 2023 through the payment date. This interest rate and administrative fee were set by the City Council in Resolution 7135.

On or after November 30, 2023, we will forward the assessment roll to Ramsey County for collection with the 2024 property taxes.

Respectfully submitted,

Gayle Bauman

Gayle Bauman

### **RESOLUTION NO. 9812**

### CITY OF MOUNDS VIEW COUNTY OF RAMSEY STATE OF MINNESOTA

### Adopting a Special Assessment Levy for Unpaid Diseased Tree Charges

**WHEREAS,** pursuant to proper notice given as required by law, the City Council has met and heard and passed upon all objections to the proposed assessment for unpaid administrative offense charges, nuisance abatement charges, and diseased tree charges.

**NOW, THEREFORE, BE IT RESOLVED** that the City Council of the City of Mounds View that:

- 1. Such proposed assessment roll, a copy of which is attached hereto and made a part hereof, is accepted and shall constitute the special assessments against the lands named therein, and each tract of land therein is hereby found to be benefited by unpaid diseased tree charges in the amount of the assessment levied against it.
- 2. The assessments as adopted and confirmed shall be payable in one annual installment if less than \$1,000 and three equal annual installments if over \$1,000 for diseased tree charges, the first of the installments to be payable on or before the first Monday in January 2024, and shall bear interest at the rate of five and one half (5.5) percent per annum from October 9, 2023 through December 31, 2024. To each subsequent installment when due shall be added interest for one year on all unpaid installments.
- 3. The owner of any property so assessed may at any time prior to the certification of the assessment to the County Auditor pay the whole of the assessment, with interest accrued to the date of payment, to the City Treasurer, except that no interest shall be charged if the entire assessment is paid within 30 days from the adoption of this resolution; and the owner may, at any time thereafter, pay to the City Treasurer the entire amount of the assessment, with interest from the date of adoption of this resolution through the date of payment, such payment must be made before November 30<sup>th</sup>, or interest will be charged through December of the succeeding year.
- 4. The City Administrator shall forthwith transmit a certified duplicate of this assessment to the County Auditor to be extended on the property tax lists of the county, and such assessments shall be collected and paid over in the same manner as other municipal taxes.

Adopted this 9<sup>th</sup> Day of October 2023.

Gary Meehlhause, Acting Mayor

(ATTEST)

Nyle Zikmund, City Administrator

(SEAL)

### City of Mounds View Diseased Tree Removal Charges Certify 23 for Pay 24 Resolution 9812 592024030

### One year assessments Interest rate 5.5%

PID#	Address	Charge	Admin Fee	Total Amount
063023210020	8335 Groveland Road	\$315.00	\$35.00	\$350.00
063023330020	7825 Gloria Circle	\$540.00	\$35.00	\$575.00
053023340044	5601 St. Stephen Street	\$675.00	\$35.00	\$710.00
083023140037	5330 Clifton Drive	\$495.00	\$35.00	\$530.00
083023140057	5323 Clifton Drive	\$585.00	\$35.00	\$620.00
063023420056	2757 Hillview Road	\$765.00	\$35.00	\$800.00
053023230038	2519 Sherwood Road	\$450.00	\$35.00	\$485.00
083023420003	2300 Mounds View Blvd	\$450.00	\$35.00	\$485.00
063023120022	8295 Red Oak Drive	\$405.00	\$35.00	\$440.00

\$4,995.00

### Three year assessments Interest rate 5.5%

PID#	Address	Charge	Admin Fee	Total Amount
063023210075	8459 Knollwood Drive	\$2,205.00	\$35.00	\$2,240.00
083023120046	5435 Erickson Road	\$990.00	\$35.00	\$1,025.00
063023110059	8310 Eastwood Road	\$6,800.00	\$35.00	\$6,835.00
083023320027	2469 Ridge Lane	\$1,485.00	\$35.00	\$1,520.00
073023130047	7350 Park View Terrace	\$1,700.00	\$35.00	\$1,735.00
083023120030	5446 Erickson Road	\$1,100.00	\$35.00	\$1,135.00
083023320004	2442 County Road H2	\$6,800.00	\$35.00	\$6,835.00
				\$21,325.00

TOTAL

\$26,320.00